MEMORANDUM

CITY/BOROUGH OF JUNEAU 155 South Seward Street, Juneau, Alaska 99801

DATE:

February 20, 2013

TO:

Planning Commission

FROM:

Ben Lyman, Planner

Community Development Department

FILE NO.:

AME2012 0006

PROPOSAL:

A Text Amendment of Title 49 and of the Comprehensive Plan for the

2012 Update.

The City and Borough of Juneau Code states in CBJ 49.10.170(d) that the Commission shall make recommendations to the Assembly on all proposed amendments to this title, zonings and re-zonings, indicating compliance with the provisions of this title and the Comprehensive Plan.

BACKGROUND

The 2012 Update to the Comprehensive Plan of the City and Borough of Juneau was considered by the Planning Commission during a series of meetings in 2012 that ended on October 30, 2012. Staff incorporated all Planning Commission-requested changes to the 2012 Draft Comprehensive Plan and published the 2013 Draft Comprehensive Plan (2013 Draft) for public review and comment. A series of five public open-house style meetings were held throughout the community between February 5 and 13, 2013 to provide information and an opportunity for public involvement in the review of the 2013 Draft.

The first batch of written public comments, those received by 4:30 PM on February 14, 2013, were presented to the Planning Commission at the Committee of the Whole (COW) meeting on February 19, 2013. During that COW meeting, Commissioners indicated that they believed that a careful review of all public comments received on the 2013 Draft would result in the level of review required by the Commission, and that little work would remain after the review of public comments was completed.

Public comments received to date are attached. Staff has attempted to respond to each comment individually, or at least thematically (with one response to several similar comments). Comments are organized by theme or by Chapter, as applicable.

RECOMMENDATION

Staff recommends that the Planning Commission review and discuss the 2013 Draft and public comments thereon, and provide direction to staff on further changes that should be made to the Draft before the Planning Commission forwards it to the Assembly for adoption.



TABLE OF CHAPTERS 2013 DRAFT Comprehensive Plan Update

[Chapter listings were inadvertently removed from the Table of Contents due to formatting changes – this document lists the Chapter locations in the 10-30-12 edition of the 2013 Draft]

Chapter 1.	Introduction and Background	1
Chapter 2.	Sustainability	
Chapter 3.	Community Form	
Chapter 4.	Housing Element	29
Chapter 5.	Economic Development	
Chapter 6.	Energy	
Chapter 7.	Natural Resources and Hazards	
Chapter 8.	Transportation	127
Chapter 9.	Parks, Recreation, Trails and Natural Area Resources	
Chapter 10.	Land Use	
Chapter 11.	Land Use Maps	
Chapter 12.	Public and Private Utilities and Facilities	
Chapter 13.	Community Services	266
Chapter 14.	Community Education and Services	
Chapter 15.	Cultural Arts and Humanities	
Chapter 16.	Historic and Cultural Resources	277
Chapter 17.	Community Development	
Chapter 18.	Implementation and Administration	
Appendix A:	Glossary of Terms Used in the Plan	
Appendix B:	Creeks, Rivers and & Lakes with Anadromous Fishery Re	
. I F	CBJ	
Appendix C:	Acronyms and Abbreviations Used in the Plan	
Appendix D:	Index	

DRAFT 2013 Comprehensive Plan of the City and Borough of Juneau October 30, 2012 Edition

Policy Summary

- POLICY 2.1. TO BUILD A SUSTAINABLE COMMUNITY THAT ENDURES OVER GENERATIONS AND IS SUFFICIENTLY FAR-SEEING AND FLEXIBLE TO MAINTAIN THE VITAL AND ROBUST NATURE OF ITS ECONOMIC, SOCIAL, AND ENVIRONMENTAL SUPPORT SYSTEMS.
- POLICY 2.2. TO MODEL SUSTAINABILITY THROUGH ITS OPERATIONS, PRACTICES, AND PROJECTS.
- POLICY 2.3 TO DEVELOP AND USE SUSTAINABILITY INDICATORS TO MEASURE JUNEAU'S PROGRESS TOWARD BECOMING A MORE SUSTAINABLE COMMUNITY.
- POLICY 3.1. TO BALANCE AVAILABILITY OF SUFFICIENT LAND WITHIN THE DESIGNATED URBAN SERVICE AREA BOUNDARY THAT IS SUITABLY LOCATED AND PROVIDED WITH THE APPROPRIATE PUBLIC SERVICES AND FACILITIES TO MEET THE COMMUNITY'S FUTURE GROWTH NEEDS AND THE PROTECTION OF NATURAL RESOURCES, FISH AND WILDLIFE HABITAT AND SCENIC CORRIDORS.
- POLICY 3.2. TO PROMOTE COMPACT URBAN DEVELOPMENT WITHIN THE DESIGNATED URBAN SERVICE AREA TO ENSURE EFFICIENT UTILIZATION OF LAND RESOURCES AND TO FACILITATE COST EFFECTIVE PROVISION OF COMMUNITY SERVICES AND FACILITIES WHILE BALANCING PROTECTION OF NATURAL RESOURCES, FISH AND WILDLIFE HABITAT AND SCENIC CORRIDORS.
- POLICY 3.3. OUTSIDE OF THE URBAN SERVICE AREA, PERMIT APPROPRIATE LOW-INTENSITY, LOW-IMPACT DEVELOPMENT THAT PROVIDES AN OVERALL PUBLIC BENEFIT IN RURAL AREAS, WHILE ASSURING THE PROTECTION OF NATURAL RESOURCES, FISH AND WILDLIFE HABITAT, WATERSHEDS, SCENIC CORRIDORS, PUBLIC ACCESS TO THE SHORELINE AND INLAND WATER BODIES, AND RECREATIONAL OPPORTUNITIES.
- POLICY 3.4. TO ENCOURAGE AND FACILITATE THE DEVELOPMENT OF NEW GROWTH AREAS IN SUITABLE LOCATIONS IN THE REMOTE AREAS OF THE BOROUGH IN ORDER TO ACCOMMODATE MASTER PLANNED, SELF-CONTAINED URBAN-LEVEL DEVELOPMENT OPPORTUNITIES OUTSIDE THE URBAN SERVICE AREA.

- POLICY 4.1. TO FACILITATE THE PROVISION AND MAINTENANCE OF SAFE, SANITARY AND AFFORDABLE HOUSING FOR ITS RESIDENTS.
- POLICY 4.2. TO FACILITATE THE PROVISION OF AN ADEQUATE SUPPLY OF VARIOUS HOUSING TYPES AND SIZES TO ACCOMMODATE PRESENT AND FUTURE HOUSING NEEDS FOR ALL ECONOMIC GROUPS.
- POLICY 4.3. TO DESIGNATE ON LAND USE MAPS AN ADEQUATE SUPPLY OF BUILDABLE LAND WITHIN THE URBAN SERVICE AREA, AND PARTICULARLY ALONG TRANSIT CORRIDORS, FOR RESIDENTIAL USE AT DENSITIES THAT CAN PRODUCE HOUSING AFFORDABLE TO ALL ECONOMIC GROUPS.
- POLICY 4.4. TO FACILITATE THE PRESERVATION AND REHABILITATION OF EXISTING HOUSING, PARTICULARLY HOUSING AFFORDABLE TO LOW-INCOME RESIDENTS.
- POLICY 4.5. TO MAINTAIN THE LONG-TERM AFFORDABILITY OF DWELLING UNITS DESIGNATED AFFORDABLE AS A CONDITION OF APPROVAL FOR THE GRANTING OF A REZONING, INCREASED BUILDING HEIGHT, REDUCED PARKING, OR OTHER ECONOMIC BENEFIT TO THE DEVELOPMENT PROJECT.
- POLICY 4.6. TO FACILITATE AND ASSIST IN THE DEVELOPMENT OF AFFORDABLE HOUSING.
- POLICY 4.7. TO ENCOURAGE PRESERVATION OF RESIDENTIAL STRUCTURES THAT ARE ARCHITECTURALLY AND/OR HISTORICALLY SIGNIFICANT TO THE CBJ AND WHICH CONTRIBUTE TO THE HISTORIC AND VISUAL CHARACTER AND IDENTITY OF THE NEIGHBORHOOD.
- POLICY 4.8. TO BALANCE THE PROTECTION AND PRESERVATION OF THE CHARACTER AND QUALITY OF LIFE OF EXISTING NEIGHBORHOODS WITHIN THE URBAN SERVICE AREA WHILE PROVIDING OPPORTUNITIES FOR A MIXTURE OF NEW HOUSING TYPES.
- POLICY 5.1. TO DEVELOP AND SUSTAIN A DIVERSE ECONOMY, PROVIDING OPPORTUNITIES FOR EMPLOYMENT FOR ALL RESIDENTS.
- POLICY 5.2. THROUGH A COOPERATIVE EFFORT WITH THE STATE OF ALASKA, TO PLAN FOR AND SUPPORT DEVELOPMENT OF AN ATTRACTIVE SETTING, FACILITIES, AND OTHER SERVICES TO ENHANCE THE STATE CAPITAL AND TO STRIVE TO PROVIDE AN ATMOSPHERE

- CONDUCIVE TO GOOD LEADERSHIP IN THE STATE, ACCESSIBLE TO AND SUPPORTIVE OF ALL PEOPLE OF THE STATE OF ALASKA.
- POLICY 5.3. TO WORK COOPERATIVELY WITH FEDERAL AGENCIES TO ENSURE THAT EXISTING JOBS STAY IN JUNEAU, AND THAT AGENCIES HAVE ACCESS TO THE FACILITIES AND INFRASTRUCTURE REQUIRED TO SUPPORT THEIR MISSION IN JUNEAU.
- POLICY 5.4. TO ENCOURAGE AND SUPPORT REGIONAL ECONOMIC DEVELOPMENT IN OTHER CITIES AND LOCATIONS IN SOUTHEAST ALASKA TO CREATE A LOCAL ENVIRONMENT OF SERVICES AND OFFERINGS ATTRACTIVE TO COMMERCE ORIGINATING FROM OUTSIDE THE CBJ, AND TO ACTIVELY PARTICIPATE IN DEVELOPMENT AND IMPLEMENTATION OF REGIONAL SUSTAINABLE DEVELOPMENT GOALS.
- POLICY 5.5. TO MAINTAIN AND STRENGTHEN DOWNTOWN JUNEAU AS A SAFE, DYNAMIC AND PLEASANT CENTER FOR GOVERNMENT AND LEGISLATIVE ACTIVITIES, PUBLIC GATHERINGS, CULTURAL AND ENTERTAINMENT EVENTS, AND RESIDENTIAL AND COMMERCIAL ACTIVITIES IN A MANNER THAT COMPLEMENTS ITS RICH HISTORIC CHARACTER AND BUILDING FORMS.
- POLICY 5.6. TO ENCOURAGE TOURISM, CONVENTION AND OTHER VISITOR-RELATED ACTIVITIES THROUGH THE DEVELOPMENT OF APPROPRIATE FACILITIES AND SERVICES, WHILE PROTECTING JUNEAU'S NATURAL, CULTURAL AND ECONOMIC ATTRACTIONS FOR LOCAL RESIDENTS AND VISITORS ALIKE, AND TO PARTICIPATE IN THE ACCOMMODATION OF THE FUTURE GROWTH OF TOURISM IN A MANNER THAT ADDRESSES BOTH COMMUNITY AND INDUSTRY CONCERNS.
- POLICY 5.7. TO SUPPORT THE JUNEAU SCHOOL DISTRICT'S MISSION TO PROVIDE EACH STUDENT WITH THE SKILLS AND KNOWLEDGE NEEDED TO BE A CONTRIBUTING CITIZEN IN A CHANGING WORLD.
- POLICY 5.8. TO SUPPORT EXPANSION AND DEVELOPMENT PLANS OF THE UNIVERSITY OF ALASKA SOUTHEAST WHILE PROTECTING THE NATURE OF ITS SETTING, WHICH IS AN INTEGRAL PART OF ITS UNIQUE ADVANTAGE.
- POLICY 5.9. TO FACILITATE AVAILABILITY OF SUFFICIENT AND SUITABLE WATER-BASED FACILITIES AND ASSOCIATED LAND-BASED ACREAGE TO SUPPORT WATER-DEPENDENT USES, AND TO WORK CLOSELY WITH THE PUBLIC AND PRIVATE SECTORS TO FACILITATE SUSTAINABLE MARINE COMMERCE, COMMERCIAL FISHING, SEAFOOD

- PROCESSING, RECREATION, PUBLIC ACCESS TO THE SHORELINE, AND ENJOYMENT OF THE WATERFRONT THROUGH DEVELOPMENT OF WELL DESIGNED PORT FACILITIES.
- POLICY 5.10. TO DESIGNATE SUFFICIENT AND SUITABLE LAND FOR ANTICIPATED COMMERCIAL AND INDUSTRIAL DEVELOPMENT AS PART OF ITS OVERALL ECONOMIC DEVELOPMENT PROGRAM.
- POLICY 5.11. TO ENCOURAGE THE LOCATION AND GROWTH OF LOCALLY-BASED BASIC SECTOR INDUSTRIES THAT PROVIDE YEAR-ROUND, FULL-TIME EMPLOYMENT AND PROVIDE TAX REVENUES THAT SUPPORT PUBLIC SERVICES.
- POLICY 5.12. TO ACTIVELY RECRUIT OUTSIDE INVESTMENT IN AND CORPORATE RELOCATION TO JUNEAU.
- POLICY 5.13. TO SUPPORT THE EXTRACTION AND PROCESSING OF MINERAL RESOURCES IN AN ENVIRONMENTALLY-SOUND MANNER, GIVING PROPER RECOGNITION TO THE UNIQUE VALUES OF THIS COMMUNITY.
- POLICY 5.14. TO SUPPORT THE DEVELOPMENT AND EXPANSION OF THE SEAFOOD INDUSTRY AND OF SERVICES AND FACILITIES THAT BENEFIT COMMERCIAL FISHING ACTIVITY AND TO ATTRACT AND RETAIN HARVESTERS, PROCESSORS, AND SUSTAINABLE AQUACULTURE ACTIVITIES IN JUNEAU.
- POLICY 5.15 TO TAKE ADVANTAGE OF JUNEAU'S FAVORABLE ELECTRICAL ENERGY ASSETS TO ADD QUALITY JOB OPPORTUNITIES.
- POLICY 5.16 TO CONSIDER THE ECONOMIC IMPACTS OF MUNICIPAL INVESTMENT AND TO PRIORITIZE PROJECTS THAT WILL RESULT IN A DECREASE IN THE COST OF LIVING FOR JUNEAU RESIDENTS OR THAT WILL CREATE A GREATER NUMBER OF JOBS IN THE COMMUNITY OR REGION.
- POLICY 5.17 TO CONSIDER THE ECONOMIC IMPACTS OF PRIVATE INVESTMENT, AND TO ENSURE THAT THE COSTS OF THOSE IMPACTS ARE CLEARLY DISCLOSED AND ADDRESSED SO AS TO NOT UNDULY BURDEN THE COMMUNITY AT LARGE.
- POLICY 5.18 TO ENCOURAGE AND SUPPORT ENTREPRENEURSHIP AND INNOVATION IN THE ECONOMY OF JUNEAU AND SOUTHEAST ALASKA.

- POLICY 5.19 TO ENCOURAGE AND SUPPORT CONTINUATION AND EXPANSION OF LOCAL AND REGIONAL RESEARCH ACTIVITIES, BOTH ACTIVITIES THAT SUPPORT REGIONAL INDUSTRY, AND THOSE THAT ATTRACT NEW JOBS AND RESEARCH DOLLARS TO JUNEAU AND THE REGION.
- POLICY 5.20. TO ENCOURAGE RESIDENTS AND BUSINESSES TO "LOOK LOCAL FIRST" FOR PURCHASES OF GOODS AND SERVICES.
- POLICY 6.1. TO WORK WITH UTILITY PROVIDERS TO ANALYZE THE LOCAL ENERGY SYSTEM, POTENTIAL RENEWABLE ENERGY SOURCES, AND EMERGING TECHNOLOGIES; TO ESTABLISH A LONG-TERM ENERGY PLAN; AND TO IMPLEMENT THAT PLAN FOR THE AFFORDABLE AND SUSTAINABLE USE OF ENERGY IN THE COMMUNITY.
- POLICY 6.2 TO SUPPORT THE DEVELOPMENT OF RENEWABLE ENERGY RESOURCES IN JUNEAU AND IN THE SOUTHEAST ALASKA REGION.
- POLICY 6.3 TO BE OPEN TO AND INVESTIGATE THE DEVELOPMENT OF A SOUTHEAST ALASKA INTERTIE.
- POLICY 6.4. TO PROVIDE COST-EFFECTIVE AND ENERGY-EFFICIENT FACILITIES, SYSTEMS AND INFRASTRUCTURE THAT STRENGTHENS JUNEAU'S ROLE AS THE STATE CAPITAL.
- POLICY 6.5. TO INCORPORATE TECHNOLOGIES AND OPERATING PRACTICES THAT WILL PROMOTE EFFICIENT AND COST EFFECTIVE ENERGY USE INTO ALL OF ITS NEW AND EXISTING BUILDINGS AND ENERGY-USING PROJECTS.
- POLICY 6.6. TO MAXIMIZE THE RATIO OF LOCAL, RENEWABLE-SOURCE ENERGY TO IMPORTED FOSSIL-SOURCE ENERGY IN JUNEAU'S INTERNAL ENERGY ECONOMY.
- POLICY 6.7 TO MAXIMIZE THE EFFICIENT USE OF RENEWABLE ENERGY RESOURCES.
- POLICY 6.8 TO INCLUDE THE FULL COSTS (DIRECT AND INDIRECT) OF ENERGY USE IN ITS ECONOMIC ANALYSES.
- POLICY 6.9 TO ENCOURAGE ELECTRICAL ENERGY USE PATTERNS THAT MINIMIZE UTILITY INVESTMENT.

- [Policies 6.10 and 6.11 were relocated, and subsequent Policies were not renumbered in the draft plan. This error will be rectified in the next draft.]
- POLICY 6.12 TO ENCOURAGE COST EFFECTIVE ENERGY EFFICIENT BUILDING AND REMODELING PRACTICES.
- POLICY 6.13 TO ENCOURAGE INDUSTRIAL AND COMMERCIAL USERS TO BE AS EFFICIENT AS POSSIBLE IN THEIR USE OF ENERGY, TO USE RENEWABLE ENERGY SOURCES, AND TO MAKE ENERGY BY-PRODUCTS AVAILABLE FOR USE ELSEWHERE IN THE COMMUNITY.
- [Policy 6.14 was relocated, and subsequent Policies were not renumbered in the draft plan. This error will be rectified in the next draft.]
- POLICY 6.15 TO INCREASE PUBLIC UNDERSTANDING OF HOW INDIVIDUAL AND CBJ GOVERNMENT ENERGY DECISIONS AFFECT INDIVIDUAL CONSUMER COSTS, AS WELL AS THE LIVABILITY AND SUSTAINABILITY OF THE COMMUNITY.
- POLICY 7.1. TO PROTECT THE REGION'S SCENIC, ENVIRONMENTAL, AND ECONOMICALLY-VALUABLE NATURAL RESOURCES FROM THE ADVERSE IMPACTS OF URBAN DEVELOPMENT. DEVELOPMENT SHALL BE CONTROLLED CAREFULLY AND, IF NECESSARY, PROHIBITED IN NATURALLY HAZARDOUS AND ECOLOGICALLY-PRODUCTIVE OR SENSITIVE AREAS.
- POLICY 7.2. TO PRESERVE AND PROTECT FISH AND WILDLIFE HABITAT, SCENIC CORRIDORS AND PUBLIC ACCESS TO THE WATER, AS WELL AS WATER-DEPENDENT USES IN PLANNING FOR USE OF COASTAL AREAS.
- POLICY 7.3. TO PROTECT RIPARIAN HABITAT, INCLUDING STREAM CORRIDORS AND LAKE SHORELINES, FROM ADVERSE EFFECTS OF DEVELOPMENT AND TO PROVIDE A HIGHER LEVEL OF PROTECTION FOR NON-URBAN SHORELINES IN PUBLIC OWNERSHIP.
- POLICY 7.4. TO ADOPT THE MOST RECENT ALASKA DEPARTMENT OF FISH AND GAME (ADF&G) INVENTORY OF ANADROMOUS FISH STREAMS FOR USE IN REVIEWING DEVELOPMENT PROPOSALS ON LAND CONTAINING WATERBODIES.
- POLICY 7.5. TO PROTECT HIGH-VALUE WETLANDS FROM ADVERSE EFFECTS OF DEVELOPMENT THROUGH LAND USE MANAGEMENT AND TO

- SPONSOR OR PARTICIPATE IN EFFORTS TO ENHANCE OR RESTORE THE ENVIRONMENTAL VALUES OF WETLANDS IN THE BOROUGH.
- POLICY 7.6. TO RETAIN ALL CBJ-OWNED CATEGORY A AND B WETLANDS IN CBJ OWNERSHIP AND TO MANAGE THEM FOR ENVIRONMENTAL PROTECTION AND PUBLIC EDUCATION. HOWEVER, WHEN DEVELOPMENT OF SUCH WETLANDS HAS BEEN DEEMED BY THE CBJ ASSEMBLY AS NECESSARY FOR THE OVERALL HEALTH, SAFETY, AND/OR WELLBEING OF THE COMMUNITY, SUCH DEVELOPMENT MAY OCCUR WHEN ADEQUATE MITIGATION OF THE LOSS OF SUCH WETLANDS IS PROVIDED.
- POLICY 7.7. TO PROTECT, MAINTAIN AND IMPROVE SURFACE WATER, GROUNDWATER AND MARINE WATER QUALITY IN ITS JURISDICTION SO THAT ALL WATERS ARE IN COMPLIANCE WITH FEDERAL AND STATE WATER QUALITY STANDARDS AND CONTINUE TO ALLOW AQUATIC LIFE TO THRIVE.
- POLICY 7.8. TO PROTECT WATERSHED AREAS THAT ARE, OR POTENTIALLY COULD BE, DEVELOPED FOR DOMESTIC WATER SUPPLIES TO PROVIDE AN ADEQUATE SUPPLY OF CLEAN, SAFE DRINKING WATER.
- POLICY 7.9. TO CONTINUE EDUCATIONAL PROGRAMS, CAPITAL IMPROVEMENT PROJECTS, AND REGULATORY MEASURES TO PROTECT AND IMPROVE OVERALL AIR QUALITY.
- POLICY 7.10. TO MINIMIZE THE EXPOSURE OF RESIDENTS TO THE HARMFUL EFFECTS OF EXCESSIVE AND/OR OBTRUSIVE NOISE, AND TO CONTROL THE LEVEL OF NOISE POLLUTION IN A MANNER THAT WILL BE COMPATIBLE WITH COMMERCE AND PUBLIC SAFETY, THE USE, VALUE, AND ENJOYMENT OF PROPERTY, SLEEP AND REPOSE, AND THE QUALITY OF THE ENVIRONMENT.
- POLICY 7.11. TO PRESERVE AND PROTECT A DIVERSITY OF FISH AND WILDLIFE HABITAT THROUGHOUT THE CBJ.
- POLICY 7.12. TO PROTECT LOCAL BIODIVERSITY, INCLUDING NATIVE FLORA AND FAUNA, FROM INVASIVE SPECIES.
- POLICY 7.13. TO PROTECT AND PRESERVE THE AREAS ON BENJAMIN ISLAND IDENTIFIED AS CRITICAL STELLAR SEA LION HABITAT.
- POLICY 7.14. TO PROTECT AREAS SURROUNDING IDENTIFIED EAGLE NESTS FROM CONFLICTING LAND USES.

- POLICY 7.15. TO PREVENT BEARS FROM GAINING ACCESS TO AND BECOMING CONDITIONED TO THE CONSUMPTION OF HUMAN-GENERATED FOOD AND GARBAGE BY PROVIDING PUBLIC EDUCATION, PROPER MANAGEMENT OF GARBAGE, AND PROTECTION OF THE NATURAL HABITAT AND FOOD SOURCES UPON WHICH BEARS DEPEND.
- POLICY 7.16. TO CONSERVE KNOWN GRAVEL DEPOSITS AND TO PROTECT THEM FROM CONFLICTING LAND USES.
- POLICY 7.17. TO MINIMIZE THE THREAT TO HUMAN SAFETY AND DEVELOPMENT POSED BY LANDSLIDES (MASS WASTING) AND AVALANCHES.
- POLICY 7.18. TO PROHIBIT RESIDENTIAL, COMMERCIAL, AND INDUSTRIAL DEVELOPMENT IN FLOODWAYS, TO REGULATE DEVELOPMENT IN FLOODPLAINS, AND TO MAINTAIN A PROGRAM OF EDUCATION, ASSISTANCE, AND INFORMATION IN ORDER TO MAINTAIN ELIGIBILITY FOR THE NATIONAL FLOOD INSURANCE PROGRAM FOR THE BENEFIT OF LOCAL PROPERTY OWNERS AND THE LENDING INDUSTRY.
- POLICY 7.19 TO WORK TO PROTECT THE INTERESTS OF THE COMMUNITY BY TAKING AN ACTIVE ROLE IN DEVELOPING MAPPING AND POLICY CHANGES AT THE STATE AND FEDERAL LEVEL.
- POLICY 8.1 TO PROMOTE AND SUPPORT AVIATION SAFETY; TO DEVELOP AND MAINTAIN AIRPORT FACILITIES MEETING THE AVIATION TRANSPORTATION NEEDS FOR JUNEAU, ITS RESIDENTS, VISITORS AND COMMERCE; AND TO WORK WITH THE PUBLIC AND PRIVATE SECTORS TO FACILITATE COMMERCE, ECONOMIC DEVELOPMENT, AND ACCESS TO ALASKA'S CAPITAL CITY.
- POLICY 8.2 TO PROMOTE BUSINESS PRACTICES THAT WILL ENCOURAGE OPEN COMPETITION BETWEEN COMMERCIAL AIR CARRIERS.
- POLICY 8.3 TO PROMOTE AND FACILITATE MARINE TRANSPORT SYSTEMS AND TO PROVIDE FACILITIES TO TRANSPORT CARGO, VEHICLES, AND PASSENGER TRANSPORTATION, COMMERCIAL FISHING INDUSTRIES, AND RECREATIONAL WATER TRAVEL.
- POLICY 8.4 TO SUPPORT THE IMPROVEMENT OF TRANSPORTATION FACILITIES AND SYSTEMS THAT REINFORCE JUNEAU'S ROLE AS THE CAPITAL CITY OF ALASKA AND A REGIONAL TRANSPORTATION AND SERVICE CENTER.

- POLICY 8.5 TO PROMOTE A BALANCED, WELLINTEGRATED LOCAL MULTI-MODAL SURFACE TRANSPORTATION SYSTEM THAT PROVIDES SAFE, CONVENIENT AND ENERGY-EFFICIENT ACCESS AND TRANSPORT FOR PEOPLE AND COMMODITIES.
- POLICY 8.6 TO PROMOTE AND FACILITATE TRANSPORTATION ALTERNATIVES TO PRIVATE VEHICLES AS A MEANS OF REDUCING TRAFFIC CONGESTION, AIR POLLUTION AND THE CONSUMPTION OF FOSSIL FUELS, AND TO PROVIDE SAFE AND HEALTHY MEANS OF TRANSPORTATION TO ALL PEOPLE.
- POLICY 8.7 TO ENCOURAGE THE TRANSPORTATION OF JUNEAU RESIDENTS, VISITORS, FREIGHT AND MAIL BY RENEWABLE ENERGY SOURCES ON BOTH PRIVATE AND PUBLIC TRANSPORTATION.
- POLICY 8.8 TO RESPOND TO THE SPECIAL TRANSPORTATION NEEDS OF EACH SUBAREA OF THE CBJ AND TO INTEGRATE THEM INTO A BOROUGH-WIDE COMPREHENSIVE TRANSPORTATION PLAN. THIS SYSTEM SHOULD SEEK TO REDUCE THE CONSUMPTION OF FOSSIL FUELS BY FACILITATING EFFICIENT ROUTES OF TRAVEL, CONVENIENT AND RAPID TRANSIT, AND SAFE MOTORIZED- AND NON-MOTORIZED TRAVELWAYS.
- POLICY 9.1. TO PROVIDE QUALITY DISPERSED OUTDOOR RECREATIONAL OPPORTUNITIES AND TO ACQUIRE AND DEVELOP SUFFICIENT LOCAL PARKS AND RECREATIONAL FACILITIES IN LOCATIONS CONVENIENT TO ALL AREAS OF THE CBJ. PLACES GIVEN PRIORITY FOR NEW FACILITIES INCLUDE RAPIDLY DEVELOPING AREAS AND CURRENTLY DEVELOPED AREAS THAT LACK ADEQUATE PARKS AND RECREATION FACILITIES.
- POLICY 9.2. TO DEVELOP AND MAINTAIN AN INTERCONNECTED NON-MOTORIZED TRAIL SYSTEM THAT IS COMPLEMENTARY WITH, AND MAY BE CONTIGUOUS WITH, UN-FRAGMENTED FISH AND WILDLIFE CORRIDORS ALONG ANADROMOUS FISH STREAMS WITHIN THE ROADED AREA THAT PROVIDES FISH AND WILDLIFE AND HUMAN ACCESS TO THE SEA FROM THE UPLANDS.
- POLICY 9.3. TO PRESERVE AS PUBLIC NATURAL AREAS THOSE PUBLICLY-OWNED LANDS AND SHORELINE AREAS THAT POSSESS IMPORTANT RECREATIONAL, SCENIC, FISH AND WILDLIFE, AND OTHER ENVIRONMENTAL QUALITIES OR ARE SUBJECT TO NATURAL HAZARDS.
- POLICY 10.1 TO FACILITATE AVAILABILITY OF SUFFICIENT LAND WITH ADEQUATE PUBLIC FACILITIES AND SERVICES FOR A RANGE OF

HOUSING TYPES AND DENSITIES TO ENABLE THE PUBLIC AND PRIVATE SECTORS TO PROVIDE AFFORDABLE HOUSING OPPORTUNITIES FOR ALL JUNEAU RESIDENTS.

POLICY 10.2 TO ALLOW FLEXIBILITY AND A WIDE RANGE OF CREATIVE SOLUTIONS IN RESIDENTIAL AND MIXED USE LAND DEVELOPMENT WITHIN THE URBAN SERVICE AREA.

POLICY 10.3 TO FACILITATE RESIDENTIAL DEVELOPMENTS OF VARIOUS TYPES AND DENSITIES THAT ARE APPROPRIATELY LOCATED IN RELATION TO SITE CONDITIONS, SURROUNDING LAND USES, AND CAPACITY OF PUBLIC FACILITIES AND TRANSPORTATION SYSTEMS.

POLICY 10.4 TO MINIMIZE CONFLICTS BETWEEN RESIDENTIAL AREAS AND NEARBY RECREATIONAL, COMMERCIAL, OR INDUSTRIAL USES THAT WOULD GENERATE ADVERSE IMPACTS TO EXISTING RESIDENTIAL AREAS THROUGH APPROPRIATE LAND USE LOCATIONAL DECISIONS AND REGULATORY MEASURES.

POLICY 10.5 THAT RESIDENTIAL DEVELOPMENT PROPOSALS, OTHER THAN SINGLE-FAMILY RESIDENCES, MUST BE LOCATED WITHIN THE URBAN SERVICE AREA BOUNDARY OR WITHIN A DESIGNATED NEW GROWTH AREA. APPROVAL OF NEW RESIDENTIAL DEVELOPMENT PERMITS DEPENDS ON THE PROVISION OR AVAILABILITY OF NECESSARY PUBLIC AMENITIES AND FACILITIES, SUCH AS ACCESS, SEWER, AND WATER.

POLICY 10.6 TO REQUIRE NEW RESIDENTIAL DEVELOPMENTS TO MEET MINIMUM CRITERIA FOR OVERALL SITE DESIGN INCLUDING PROVISION OF LIGHT, AIR AND PRIVACY.

POLICY 10.7 TO DESIGNATE ON LAND USE AND ZONING MAPS, AND TO PROVIDE SERVICES TO, SUFFICIENT VACANT LAND WITHIN THE URBAN SERVICE AREA APPROPRIATELY LOCATED TO ACCOMMODATE FUTURE COMMERCIAL AND INDUSTRIAL USES.

POLICY 10.8 TO ENCOURAGE AND STRENGTHEN JUNEAU'S POSITION AS A REGIONAL TRADE CENTER FOR SOUTHEAST COMMUNITIES.

POLICY 10.9 TO ENCOURAGE AND STRENGTHEN JUNEAU'S POSITION AS AN INTERNATIONAL VISITOR DESTINATION BY PROTECTING THE RESOURCES AND ASSETS THAT MAKE IT ATTRACTIVE TO VISITORS, INCLUDING ITS NATURAL ENVIRONMENT, SCENIC BEAUTY, CULTURAL

DIVERSITY, HISTORIC RESOURCES AND DIVERSITY OF ACTIVITIES AND EXPERIENCES. VISITOR DESTINATIONS SHOULD CONVEY AUTHENTIC JUNEAU WILDERNESS, RECREATION, HISTORY AND CULTURAL ARTS EXPERIENCES WHILE PROTECTING THOSE RESOURCES FROM OVERUSE AND DEPLETION.

POLICY 10.10 TO ENCOURAGE SMALLSCALE NEIGHBORHOOD CONVENIENCE COMMERCIAL USES IN APPROPRIATE AREAS IN NEW NEIGHBORHOODS AND WITH APPROPRIATE OPERATING MEASURES WITHIN EXISTING NEIGHBORHOODS.

POLICY 10.11 TO FACILITATE THE CAREFUL DEVELOPMENT OF ECONOMICALLY-VALUABLE NATURAL RESOURCES WHILE AVOIDING, MINIMIZING, AND/OR MITIGATING ADVERSE ENVIRONMENTAL AND/OR ECONOMIC IMPACTS TO OTHER LOCAL OR REGIONAL BUSINESS SECTORS.

POLICY 10.12 TO DESIGNATE AND RESERVE WATERFRONT LAND WITH ADEQUATE SERVICES AND IN APPROPRIATE LOCATIONS FOR WATER-DEPENDENT RECREATION, PUBLIC ACCESS AND COMMERCIAL/INDUSTRIAL ACTIVITIES WHILE PROTECTING IMPORTANT FISH AND WILDLIFE HABITAT AND OTHER COASTAL RESOURCES.

POLICY 10.13 TO PROVIDE FOR AND ENCOURAGE MIXED USE DEVELOPMENT THAT INTEGRATES RESIDENTIAL, RETAIL AND OFFICE USE IN DOWNTOWN AREAS, SHOPPING CENTERS, ALONG TRANSIT CORRIDORS, AND IN OTHER SUITABLE AREAS.

POLICY 10.14 TO RESERVE SUFFICIENT LANDS TO SUPPORT THE DEVELOPMENT OF PUBLIC FACILITIES THAT ARE ANTICIPATED TO BE NEEDED BY THE COMMUNITY IN THE FORESEEABLE FUTURE, INCLUDING RIGHTS-OF-WAY, SCHOOL SITES, PARKS, STREAM CORRIDORS, AND OTHER PUBLIC FACILITIES.

POLICY 10.15 TO RESERVE SUFFICIENT LANDS AND FACILITIES TO SUPPORT THE STATE CAPITAL FUNCTIONS IN DOWNTOWN JUNEAU, INCLUDING THE PROVISION OF ADEQUATE TRANSPORTATION, HOUSING, COMMERCE, COMMUNICATIONS SERVICES, CULTURAL AND ENTERTAINMENT ACTIVITIES AND OTHER SUPPORT SERVICES.

POLICY 12.1 TO PLAN FOR THE TIMELY AND EFFICIENT PROVISION OF AN APPROPRIATE LEVEL OF PUBLIC FACILITIES AND SERVICES IN ALL DEVELOPED AND DEVELOPING AREAS WITHIN THE URBAN SERVICE AREA.

- POLICY 12.2 TO EXTEND PUBLIC WATER, SEWER, STORM DRAINAGE, AND EARTH RETENTION FACILITIES TO ALL AREAS WITHIN THE URBAN SERVICE AREA.
- POLICY 12.3 TO ENCOURAGE THE PROVISION OF AN ADEQUATE SUPPLY OF HYDROELECTRIC ENERGY AND OTHER RENEWABLE SOURCE ELECTRICAL GENERATING FACILITIES TO PROVIDE FOR THE CONTINUED GROWTH AND DEVELOPMENT OF THE COMMUNITY.
- POLICY 12.4 TO FACILITATE THE REDUCTION OF WASTE MATERIALS GENERATED AND DISPOSED BY HOUSEHOLDS AND BUSINESSES THROUGH PROMOTION OF AN AGGRESSIVE SOLID WASTE DIVERSION PROGRAM INCLUDING ACTIVITIES FACILITATING WASTE PREVENTION, REUSE AND RECYCLING.
- POLICY 12.5 TO PROMOTE EFFICIENT, SAFE, CONVENIENT, COST—EFFECTIVE AND ENVIRONMENTALLY—SOUND METHODS FOR THE DISPOSAL OF SOLID AND HAZARDOUS WASTE.
- POLICY 12.6 TO ENCOURAGE WASTE REDUCTION, REUSE AND RECYCLING ACTIVITIES THAT HAVE POSITIVE ECONOMIC AND/OR ENVIRONMENTAL BENEFITS.
- POLICY 12.7. TO ASSIST IN THE IDENTIFICATION AND MITIGATION OF IMPACTS ASSOCIATED WITH HAZARDOUS MATERIALS.
- POLICY 12.8. TO CARRY OUT AND IMPROVE PROGRAMS THAT WILL BOTH REDUCE AND ELIMINATE LITTERING AND ACCUMULATION OF JUNK WITHIN THE BOROUGH AS WELL AS CLEAN UP SUCH MATERIAL WHEN IT IS FOUND.
- POLICY 12.9. TO REQUIRE IMPROVEMENTS TO RIGHTS-OF-WAY TO MEET MINIMUM STANDARDS FOR PUBLIC SAFETY AND MAINTENANCE, AND TO ENSURE THAT EXISTING RIGHTS-OF-WAY ARE MAINTAINED AND PROTECTED FROM ENCROACHMENT SO AS TO FACILITATE THEIR USE IN PROVIDING ACCESS AND THE PROVISION OF URBAN SERVICES.
- POLICY 12.10. TO MANAGE ON-STREET PARKING RESOURCES AS AN INTEGRAL PART OF THE ROADWAY SYSTEM THAT MUST BE CONSIDERED IN THE CONTEXT OF TRANSPORTATION, ACCESS, SAFETY, AND THE MAXIMUM BENEFIT TO THE COMMUNITY.
- POLICY 12.11 TO PLAN FOR AND TO ESTABLISH LAND USE CONTROLS ON WIRELESS COMMUNICATIONS FACILITIES IN A MANNER THAT IS

APPROPRIATE FOR THE COMMUNITY AND WITHIN THE PARAMETERS ESTABLISHD BY FEDERAL LAW.

- POLICY 13.1 TO PROVIDE ADEQUATE AND EFFICIENT POLICE PROTECTION FOR THE COMMUNITY.
- POLICY 13.2 TO PROVIDE ADEQUATE AND EFFICIENT FIRE PROTECTION AND FIELD EMERGENCY MEDICAL CARE FOR ALL. IT IS FURTHER THE POLICY OF THE CBJ TO MAINTAIN AN INCIDENT RESPONSE ORGANIZATION TO EFFECTIVELY RESPOND TO LARGE-SCALE EVENTS AND DISASTERS.
- POLICY 13.3 TO PROMOTE QUALITY MEDICAL AND SOCIAL SERVICES IN THE CBJ TO ENSURE THE SAFETY, HEALTH, WELLBEING AND SELF-SUFFICIENCY OF ITS RESIDENTS.
- POLICY 14.1 TO PROVIDE A STRONG SYSTEM OF HIGH QUALITY PUBLIC EDUCATION TO ENABLE ALL STUDENTS TO BECOME WELL EDUCATED, INFORMED RESIDENTS WHO UNDERSTAND AND APPRECIATE DIVERSE CULTURES AND WHO ARE EQUIPPED TO PURSUE FURTHER EDUCATION AND COMPETE SUCCESSFULLY IN THE WORK FORCE.
- POLICY 14.2 TO FOSTER LITERACY AND TO PROVIDE FREE ACCESS TO LIBRARY FACILITIES AND SERVICES.
- POLICY 14.3 TO SUPPORT THE PROVISION OF QUALITY CHILD CARE IN A SAFE LEARNING ENVIRONMENT BY WELL-TRAINED EDUCATORS AND CHILD CARE PROVIDERS.
- POLICY 15.1 TO SUPPORT THE ARTS AS A VITAL ELEMENT OF COMMUNITY LIFE AND TO RECOGNIZE THE IMPORTANT ROLE THAT THE ARTS PLAY IN THE CULTURAL, SOCIAL, AND ECONOMIC WELL-BEING OF THE COMMUNITY. IT IS FURTHER THE POLICY OF THE CBJ TO STRENGTHEN ITS ROLE AS A REGIONAL CULTURAL RESOURCE TO THE COMMUNITIES OF SOUTHEAST ALASKA.
- POLICY 16.1 TO IDENTIFY, PRESERVE AND PROTECT JUNEAU'S DIVERSE HISTORIC AND CULTURAL RESOURCES, AND TO PROMOTE HISTORIC PRESERVATION AND ACCURATELY REPRESENT JUNEAU'S UNIQUE HERITAGE THROUGH PUBLICATIONS, OUTREACH, AND HERITAGE TOURISM.

- POLICY 16.2 TO IDENTIFY HISTORIC RESOURCES WITHIN THE CBJ AND TO TAKE APPROPRIATE MEASURES TO DOCUMENT AND PRESERVE THESE RESOURCES.
- POLICY 16.3 TO INCREASE PUBLIC AWARENESS OF THE VALUE AND IMPORTANCE OF JUNEAU'S ARCHAEOLOGICAL AND HISTORIC RESOURCES, AND TO EDUCATE, ENCOURAGE, AND ASSIST THE GENERAL PUBLIC IN PRESERVING HERITAGE AND RECOGNIZING THE VALUE OF HISTORIC PRESERVATION.
- POLICY 16.4 TO PRESERVE AND PROTECT THE UNIQUE CULTURE OF JUNEAU'S NATIVE PEOPLES, INCLUDING BUILDINGS, SITES, ARTIFACTS, TOTEMS, TRADITIONS, LIFESTYLES, LANGUAGES, AND HISTORIES.
- POLICY 16.5 TO PROMOTE RESPONSIBLE HERITAGE TOURISM THAT ACCURATELY REPRESENTS JUNEAU'S UNIQUE HISTORY, WHILE PROTECTING THE RESOURCES FROM OVERUSE OR HARM.
- POLICY 17.1 TO COORDINATE DEVELOPMENT ACTIVITIES OF THE PRIVATE AND PUBLIC SECTORS FOR PROJECTS THAT ARE CONSISTENT WITH THE *COMPREHENSIVE PLAN* AND MEET IMPORTANT PUBLIC NEEDS.
- POLICY 17.2 TO HOLD CERTAIN LANDS IN THE PUBLIC TRUST, AND TO DISPOSE OF CERTAIN LANDS FOR PRIVATE USE WHEN DISPOSAL SERVES THE PUBLIC INTEREST.
- POLICY 18.1 TO ESTABLISH THIS *COMPREHENSIVE PLAN* AS THE PRIMARY POLICY DOCUMENT WITH WHICH TO GUIDE RESOURCE CONSERVATION AND FUTURE GROWTH AND DEVELOPMENT AND TO MANAGE THE PHYSICAL ENVIRONMENT.
- POLICY 18.2 FOR THE PLANNING COMMISSION TO INITIATE A GENERAL REVIEW OF THE COMPREHENSIVE PLANTWO YEARS AFTER THE ADOPTION OF THE LAST UPDATE, AND TO MAKE RECOMMENDATIONS TO THE ASSEMBLY TO AMEND IT AS NECESSARY TO REFLECT CHANGING CONDITIONS AND NEEDS AND TO CONSIDER AND ENACT AMENDMENTS TO THE PLAN AND LAND USE MAPS, INCLUDING AMENDMENTS TO THE URBAN SERVICE AREA BOUNDARY, AT ANY TIME THE PLANNING COMMISSION AND ASSEMBLY DETERMINE THAT AMENDMENTS ARE NEEDED.

POLICY 18.3 FOR THE PLANNING COMMISSION TO UNDERTAKE A FULL UPDATE OF THE *COMPREHENSIVE PLAN* AT LEAST ONCE EVERY TEN YEARS AND TO MAKE RECOMMENDATION TO THE ASSEMBLY TO AMEND IT AS NECESSARY.

POLICY 18.4 TO MAINTAIN AN ONGOING RESIDENT INVOLVEMENT PROGRAM IN RELATION TO LAND USE PLANNING.

POLICY 18.5 TO FACILITATE INTER-GOVERNMENTAL COORDINATION SO THAT DECISIONS AFFECTING LOCAL PLANNING AND DEVELOPMENT ARE RENDERED IN AN EFFICIENT AND CONSISTENT MANNER.

POLICY 18.6 TO DEVELOP A SIX-YEAR CAPITAL IMPROVEMENT PROGRAM TO IMPLEMENT THE *COMPREHENSIVE PLAN* BY COORDINATING URBAN SERVICES, LAND USE DECISIONS, AND FINANCIAL RESOURCES AND TO PROVIDE ADEQUATE FUNDING FOR CAPITAL IMPROVEMENTS TO ENSURE THE POLICIES, STANDARD OPERATING PROCEDURES, DEVELOPMENT GUIDELINES, IMPLEMENTING ACTIONS AND SUBAREA GUIDELINES OF THE *COMPREHENSIVE PLAN* ARE IMPLEMENTED.

Public Comments on DRAFT CBJ Comprehensive Plan, 2013 Update

Comments Below Were Received Before 3:30 PM, February 21, 2013

Comments on Review Timeline:

Friday is too soon for written
comments to be due. I have been
diligent in my efforts & have barely
scratched the surface.
I've completed my review of
Chapter I: Barely touched Chapter 4
and my husbard sport some time on
(nopter 1 12 so I have DDSINVations
on that Chapter, but I need more
time.
170K words compared to is a
Lot for the community to review in
one wk's time.

I have been asked to request an extension of the review period for the new comprehensive plan update by numerous members of our association and board members. The staff has been paid to work on the draft plan for many months, while the public has only had a short time to review and make comment. It is unrealistic to ask the public to make meaningful comments on a 320 page document in this short of time. There are many changes proposed, how they will affect each industry, neighborhood, and the community needs more time to be decided.

I am asking on behalf of the Southeast Alaska Building Industry Association that the comment period be extended allowing for further review by the industries that will be affected by these proposed changes. The comment deadline of 4:30 PM on Thursday, February 14, 2013 was only for inclusion in this summary of comments (additional summaries will follow as additional comments are received) and for presentation to the Planning Commission prior to their February 19, 2013 meeting. Comments will continue to be accepted throughout the review and adoption process. Please see http://www.juneau.org/cddftp/DRAFTCompPlanReview.php for the schedule of upcoming meetings and comment deadlines.

Thanks for the sequence of Public Meetings and the time staff has given to this guiding document.

General or Organizational Comments:

Reviewing the Comprehensive Plan draft is difficult and confusing for citizens. The growth of the document has only added to complexity and difficulty to comprehend as one sentence will impact others that are difficult to find.

I suggest that the Comprehensive Plan be scheduled for a rewrite to eliminate the unnecessary verbiage and return it to a document of a size and scope that can be useful. It has experienced such mission creep that it has become useless.

Please reduce its size so that it will be possible to make understandable and perhaps even a useful document

Commissioners- After spending more then a hour reading the plan I have come to the conclusion that it il take hours to review this document. I further noticed that the plan was reviewed by several groups such as the Affordable Housing Commission, neighborhood associations, etc. However there is an apparent lack of review by private developers and builders. This is the very group that must work within the guidelines of this plan. I suggest that the commission send the plan back to staff with direction to request the Southeast Alaska Building Industry Association, private engineers and architect to review the plan, giving them at least 30 days to make their comments before the commission undertake the lengthly review of the proposed comp plan.

If the Chamber of Commerce is correct in that this proposed plan is 100 pages greater then Anchorage's plan I'm dumfounded how this could be? With less then 10

% population of Anchorage, less land mass, less industry, etc. how can this be possible?

As a builder in this community I must disagree with staffs comments that this is a update and not a rewrite. It has been reported that clarity was the main change. I disagree. I find several conflicting chapters, one says "highest and best use", the other says "preserve open space".

When this happens it seems that staff has the option to pick and choose from the plan to support or deny a proposed development.

The complexity of the plan is too much. More time is needed to review a document of this size.

As President/CeO of Goldbolt, mo. I felt that it was important for me to review the proposed changes to the comprehensive plant is wen that remotificately new to this position, I decided that I should become familiar with the plantinits entirety, particularly as it impacts our substantial ownership at both code and West Douglas.

Imaging my dismay when I saw that it is over \$10 pages long. Hecoming familiar with the plan and assessing the impacts to Saidheit and its share bolders, would be no simple task.

With all our respect to those who have seen involved in crafting this plan and its latest proposed revision, the plan is our personal at best. It contains many aspirational goals whose practicality and costs are not specified. It is a document that the vast majority of the populate can celther comprehend nor use in making personal accordance on such as whether to start a business or develop a new subdivision. Indeed, are all of the aspirational statements according with respect to the majority of the process? How do we know those things?

Only those with the time, money and energy Jand likely daid experts; to work through the process as set forth by this clan can hope to comprehend it and use it for decision making.

There are a number of things you might consider in improving the plan. For a start, you might set a goal of cutting the number of pages at least in half, tightening up the writing and considering again what the realistic scope of the document should be. This document should not be a milistone around the neck of those wishing to be a positive force for economic development, but rather a clear readmad.

Thave dearf with vaccius strategic plans for many years and if I have learned one thing, it is that a 800 page plan cannot be executed because it cannot be executed. Thying to come to grips with its complexity can only allow the process down and increase costs.

I recognize that the cianning commission staff and commissioners may feel that they have a good grasp of the plan, its intent and now it should be Implemented. But for the commissioners in particular, to the extent that you are not comfortable with your grasp of where this glan is headed. I suggest that you also get the process down and parhaps take a chapter by chapter approach to find tuning this document.

Finally, I recognize that I may be viewed as alle to this process and that the train has already left, the station. But I am not new to planning and this is not an effective dish, regardless or where you may went it to take you. The apoption of a comprehensive dish should not be taken lightly as the colley implications are appropriate.

A brief review of the draft did not provide a clear understanding of the comp plan goals and objectives as regards the clear and present challenge to Juneau; i.e., how to grow our economy and employ our citizens while avoiding unacceptable impacts. As noted in the introduction, state and federal spending (oil money) is declining. As a consequence, we must diversify [grow] our economy to maintain employment, population, tax revenues, and cultural opportunities. I am not seeing these objectives as front and center to the plan. Each and every initiative, standard, map, limitation, etc. should be justified by its potential to facilitate employment, population, tax revenue, and cultural opportunity, while controlling unwarranted impacts. Unwarranted impacts are those that would violate, local, state, or federal law. Where are these standards listed or referenced and by what means is the comp plan evaluated against them? Does the plan make it harder to comply or easier? Are there contradictions? Please keep it simple, keep it efficient, keep it flexible, and keep it directed toward facilitating economic opportunity – not limiting it.

This plan is now far too large and unwieldy to be used by developers, the public, or even staff. Arbitrary application of the plan is likely to result. You have added too much. It has become an Edsel. This exercise started with just a few needed updates. Why not do those separately and scrap the rest. Start over to make a useable plan. Otherwise it will become the 800 pound gorilla on the shelf.

The comments above regarding the complexity and length of the draft Comprehensive Plan are indisputably accurate, and echo similar statements by Planning Commissioners, staff, Assembly members, and other members of the public.

The current draft update is only the latest in a long string of Comprehensive Plans that have been structured in essentially identical ways, from the 1984 version to the 1996, 2004, and 2008 updates. Over the last thirty years, as our community has grown, more

and more information has been piled onto the original framework, resulting in a document that has been increasingly cumbersome with nearly every revision.


The current update process began in 2011, and was intended by the Assembly, city management, Planning Commission, and other CBJ staff to be a fairly simple update of data and "hard" changes (new infrastructure, Kensington mine opening, etc.). During the Planning Commission's line-by-line review of the draft plan chapters, they asked for more substantial review and revision to several chapters, and the scope of the update grew significantly to the present draft update.

Although the Planning Commission, stakeholder groups, and staff have worked hard to reorganize and rephrase chapters so as to make the document more accessible, I believe that there is widespread if not universal agreement that this 2013 update will be the last in the line of CBJ Comprehensive Plans drafted on the 1984 framework. It is time to start again with a blank page and our basic goals and policies to guide us in drafting a new, strategic Comprehensive Plan.

That said, there are important changes proposed in the 2013 update that need to be adopted in order to enable long-awaited changes to our Land Use Code, CBJ 49, to provide for higher density development near transit lines with lower parking requirements and other trade-offs (Bonus Eligible Area map, Chapter 11). Accordingly, it is important that the 2013 update continue its progress towards eventual adoption at this time.

Thanks very much for the feedback. Based on your comments regarding CBJ 49 I would certainly not object to the adoption of the revised plan provided that the assembly commits to the fresh start you describe below.

[Response to CBJ staff response above]



The "serial," "Oxford," or "Harvard comma," as it is known, is a punctuation option but is not mandatory. In some instances it eliminates ambiguity, and in others it induces it.

The plan is too detailed, wordy and repetitive in every chapter. The plan needs to be edited and reduced, by at least half, keep it simple. The plan should be a plan and refer to policy but should not be used as policy.

An example of wordiness is a paragraph in Chapter 4 page 113.

Shelter costs (e.g. rent/mortogage, utilities, maintenance, and taxes) can easily exceed 50% of a household's gross income, leaving very little income for food, clothing, transportation, medical care and other living expenses.

For example remove "leaving very little income for food, clothing...." Feelings and fluff are not needed in a comprehensive plan. We know that may sound picky but there are too many instances of "feelings and opinions" in the document that are not relevant to the overall plan and make for a longer document

We are pointing this out in only one chapter to keep this email brief but we hope you get the point that we are trying to make.

As with similar comments above, your comment is well taken and generally agreed upon. Although much of the text describing "feelings and opinions" was struck from early drafts of the 2008 update before it was adopted, and others have been struck in this 2013 update, many such instances remain. Rather than postpone adoption of this update for a comprehensive edit of the draft, staff recommends that the next update to the Comprehensive Plan begin with a blank slate and only use the adopted plan as a guide and a starting place, not a template. The next update process will likely begin in 2015.

Listed by Chapter:

1. Introduction and Background

p3-Community History, Alaska Natives have been
here 10Kyrs before the Euro-Americans arrived.
We should take more care with how we
represent that part of our History. They don't
have "Tribes" or "Miefs". Those are conventions
imposed on ylum. & there is a I will submit
a suggestion for alternative language for consideration. There is no way to include Kadwalee (aka Kowee)
There is no way to include Kadwa ee (aka Kowee)
without offending someone, so my version removes
him from the story.

These suggestions will be forwarded to the Planning Commission for consideration.

p.4 These entire paragraph beginning "The mid-
eighties" needs to be rewrited so the statistics
agree with what shows in Chapter 4.
There are composing vacancit rates.
p. 4 Gays vacarry is less than 1% for all
types of houses exapt much family apts,
Vacancy Rates & very close to 5%
Vacancy Rates = very close to 5%
or higher except for I beam multifamily
The US Courses for 2010 gays NU'S
varancy rate is 5.1%
600 JEDC Economic Indicators Show the
of Homes, Sold/4R over the last
several years & that as ! well over 5%
(From memory).
78

These suggestions will be forwarded to the Planning Commission for consideration.

p. 5 GFZ 5th line from the end, where it says.
"I Juneau" in general? You should add "which
is intended to include all of the communities
within the area."

This suggestion will be forwarded to the Planning Commission for consideration.

p.9 The work	d "NOT" does not belong our. This information 150 o
'in the Sidet	our. This information 15To.
SHOULD BE.	intended to describe policy or sidered when reviewing a projec
be used cons	sidered when reviewing a project
etc	UVV

The purpose of the sidebars, as determined by the Planning Commission during discussion of Comprehensive Plan organization and formatting, is that they are to contain background information or explanations that inform Policies, Development Guidelines, Standard Operating Procedures, or Implementing Actions.

2. Sustainability

Ch2, 2.1 - IA13. Do not specifically reference LEED, LEED may not be the best measure of sustainability in our climate and location.

This comment will be forwarded to the Planning Commission for consideration. It should be noted, however, that 2.2-IA5 refers to the existing standards adopted in Ordinance 2012-42, which in turn specifies LEED certification of construction and reconstruction of city-owned buildings. Similarly, specifying LEED certification eligibility – but not certification as a requirement - in 2.1-IA13 for public and private sector construction recognizes the importance of the concepts embodied in LEED without mandating conformance with a system that is not a perfect fit for Juneau's climate.

3. Community Form

Ch3, of Urban: It is a real stretch to call some of these areas urban.

This section defines "urban" to mean the areas listed; although they are hardly "urban" when compared to large cities, they are the "urban" areas of Juneau.

Ch3. p3, paragraph 1, last sentence. In Juneau reasonable walking distance to public transit is 1/8 mile, not ¼ mile. This is a function of show, show removal and the lack thereof, wind and rain, the general lack of canopied or otherwise weather-protected bedestrian routes except in the bid business district of downtown Juneau. I say this based on 20 years of living (admittedly downtown) without a car and depending almost exclusively on walking and public transportation. ¼ mile of walking, with small children and groceries through show, slush, and blowing rain is not reasonable.

Ch3, p6, Transit Oriented Development. As noted above, transit-oriented development should be within 1/8 mild of public transit, unless weather protected pedestrian routes are provided, in which case the development can be within 1/8 mile of an unprotected, pius up to 1/8 mile of a protected pedestrian route.

[The two comment boxes above were separate comments by the same individual, but are responded to here as a single comment]

There is no doubt that weather can affect travel patterns and modes of transportation for people in Juneau; however, given the "right" built environment, especially where canopies are provided over sidewalks, but also where continuous sidewalks or other dedicated routes, and a wide mix of trip origins and destinations (home, work, school, shopping, etc.) longer walking trips become more reasonable. The Journal of the National Transportation Research Board, No. 2140, includes the report "Assessing Impact of Weather and Season on Pedestrian Traffic Volumes." This report found that "weather such as cold temperatures or precipitation directly and consistently reduces aggregate levels of walking by only a moderate amount (less than 20%). Programs to alter habits and perceptions and extend the walking season may be viable." (p.42)

Furthermore, a relatively high number of people already walk to work in Juneau; the U.S. Census' American Fact Finder (Three-year, 2009-2011 data) reports

that 8.4% of Juneau residents (zip code 99801) and 7.2% of Douglas residents (zip code 99824) walk to work; compared to the 5% of Juneau residents who ride transit to work and the 10.5% of Douglas residents who ride transit to work, the percent of the population who walks to work is not insubstantial, and is likely to increase as more walkable neighborhoods centered around transit facilities are developed at higher densities and with a greater mixture of uses.

Ch3, p4, second sentence: "Most of the community's flat, dry parce's within the USAB or the roaced area have been developed." This point should be emphasized and explained, particularly this history of land development in Juneau. It may not be generally uncerstood that over the past 60 years Juneau has already developed all the easy land.

This comment will be forwarded to the Planning Commission for consideration.

Ch 3, p6, first bullet of Typical elements: Two bus transfers is one too many for people fiving in Juneau without cars. When busses run infrequently (less than every 15 minutes) and winter weather often causes missed transfers, one transfer is manageable, but two are not. For two bus transfers to be manageable, Capital Transit service must improve significantly.

This comment will be forwarded to the Planning Commission for consideration.

The Comprehensive Operational Analysis, Transit Development Plan, and Transit Improvement Plans that the CBJ is negotiating a contract with Nelson\Nygaard Consulting Associates to complete will address service headways (time between buses at any given location on a route) and transfers, among other service concerns.

Land Disposal

I would like to see CBJ think more about leasing land, rather than disposing of it, as a way to create more affordable housing in Juneau. This would be especially appropriate for mobile home parks and other types of semi permanent dwellings.

The particular mechanisms of land management are not covered under the draft Comprehensive Plan, and have not been covered by previous editions of the Comprehensive Plan either. The CBJ Lands Management Plan (LMP) of 1999 is available at http://www.juneau.org/lands/documents/LandManagementPlan-1999Update_000.pdf. The LMP focuses on disposing of CBJ property through sale, but does mention that leases can be appropriate for some development, and notes that leases are authorized by municipal code. A new Implementing Action to investigate leasing, rather than selling, CBJ land may be appropriate and will be suggested as a possibility to the Planning Commission and Affordable Housing Commission.

	Concerns, Questions:	tandords 0 D-10, D-15, D-18
Allow	higher Bldg heig	His.
Allow	higher parceillage o	Lot Coverage with 3klg.
Decre	ose minimum vege	lative courage 70.
Allow	decreased parking reg	Services
Revise securd	by sewa + Woter	ds for troits of land
	ise Set Back Re	

All of the suggestions listed above relate to CBJ 49, the Land Use Code, and not to the Comprehensive Plan (CBJ 49 is a tool used to implement the Policies of the Comprehensive Plan). Staff recently sponsored changes similar to those listed for commercial zones (LC, GC, as well as MU2), with increases of 10' to the maximum height limit in those zones and substantial changes to the maximum density limits in those zones as well. These changes were supported by the Comprehensive Plan, and similar changes may be appropriate for some of the multi-family residential zones listed, while others may affect community character too much for the community to support.

Following the adoption of the 2013 Comprehensive Plan, staff will bring draft ordinances allowing for "bonus provisions" that will affect many of the items listed, such as parking requirements, height limits, vegetative cover requirements, setback requirements, and more.

The following points to the overall plan are based on our desire for Quality of Life Indunesia. We have children and grandchildren Living here, we want all probable home sweets lip for them, not the opportunity to rent on approximent in a high density housing unit, but a place to call their own, to grow in and have an investment that grows, for them not a developer.

1. The plan reads as if we were developing Pertiand or brattle. People do not come Alaska or certain in luneau to live in Liigh Bise, buildings so rounded by lighted walkways and it areas where you can't book out your back door to see the northern lights or the stains. Forcetts are not linking from a peobet playground som rail stories below to they can take their kids to play on the weekend, they want a small piece of land and home to call their down where their kids can play out the back door while they cook dimen. We oppose any city regulations that require expensive and unaccessary nural and subtriban substition development to the detriment of afforcable housing.

2. We emporage the city to reduce regulations to allow more rural development, of property, people should have the choice to live on a chip scaled or city coard, with sectic and wells if that is what they choose. But it of luneau was developed that way and as growth has occurred property owners could choose to get on the grid so to speak as the utilities developed. Thank goodness that we have the opportunity to hulld on the Bank Loop tild and have a septic system intil the sever system reached our area. It years later. We have to soop looking at every parcel or potential high density housing. High density housing is not healthy Alaska living.

The Community Form chapter describes how Juneau must provide a mixture of housing types, environments, and urban forms. There are many people with a wide variety of ideas of where they want to live in terms of the built environment, and the plan attempts to capture that need and to provide for forms from rural to urban, with many variations between (single family residential neighborhoods, multi-family neighborhoods, and various mixtures of uses). The plan aims to focus development along existing urban services (water, sewer, transit) so as to reduce the cost of each unit, and to make residences and destinations (jobs, school, shopping) closer together for those who desire to live in such areas. The Urban Service Area Boundary adopted in 1971 aims to focus development within a defined area so as to reduce development and maintenance costs. Outside that area, property can still be developed at a rural level, and indeed it cannot be developed more densely because sewer must be disposed of on-site beyond that boundary, which requires larger lot sizes. Thus, both the adopted and draft plan would also "oppose any city regulations that require expensive and unnecessary rural and suburban subdivision development to the detriment of affordable housing." The question, then, is what level of infrastructure development is necessary for given levels of development? The required level of infrastructure (paving, curbs, gutters, sidewalks, street lights, etc.) is determined through a public process and adopted by the Assembly as ordinances (primarily with CBJ 49, Land Use, although also in other CBJ ordinances) that must be consistent with the Comprehensive Plan.

The Comprehensive Plan identifies different parts of the borough for various types of development in the Land Use Maps (Chapter 11). Relatively little land is identified for high density housing; in fact, the HDR (High Density Residential) land use designation appears in the land use designation descriptions, but does not appear on a single map. All of the land that is identified for high-density housing is in a commercial or mixed-use designation (such as TTC – Traditional Town Center).

i. We encourage the City to review its land holdings for future sales to private ownership. We encourage the city to develop a plan for small, 32 acre to medium, 1 acre lot development of property owned by the city. We encourage this to be done in a manner that remains affordable and does not include strict subdivision rules, such as slowvalks, making it affordable to develop. The lots could only be purchased by inclividual property owners and not contractors or lovestors. In the recent past the residential properties along Glacier Hwy shows Auke Hay have been sold to UAS. These properties worth millions of dollars were removed from the property tax base. This continues to be a problem in timeau with City, State, Lederal lands in a notaxy basis. Beleasing City owned land into private ownership adds properties hack into City revenues, helping to reverse the removal of properties into tax free status and provides more land at affordable prices.

The CBJ has conducted extensive research and planning on this very topic. Please see http://www.juneau.org/clerk/ASC/LC/Hill%20560/Switzer.php and http://www.juneau.org/clerk/ASC/LC/Hill%20560/PedersonHilllAccessStudy.php for studies of how two priority areas might be developed. These two properties were selected after a thorough review of all CBJ-owned properties to determine "buildable": which the most this study is available http://www.juneau.org/clerk/ASC/LC/Hill%20560/CBJComprehensivePlanUpdat e2006,php and is highly recommended reading, given the suggestions you make above regarding CBJ land disposal.

6. Designify in a nutshell, step trying to complicate things, make it design do business, quit tightening rules that discourages home awarership. Keep your planning of Portional type living to downtown and the arrors close around it and leave the valley as rural as it can be light. Stop trying to torce growth in luneau, what's wrong with the population as it is? We don't really need to have a community of 50,000 restricts.

Recently-adopted changes to the Land Use Code, CBJ 49, include provisions that allow "bungalow" subdivisions with smaller lots (50% of normal lot size requirement) and a limit on the size of the home that can be built on these small properties, with the intent of facilitating home ownership. Bungalow lots must be on public sewer, so they will not impact rural areas, but can help provide housing in existing neighborhoods and newly developed areas.

Mixed-use and high-density land development patterns are constrained by the Land Use Maps (Chapter 11) to areas around traditional community centers (Douglas, downtown Juneau, around the Nugget and Mendenhall Malls, and the Auke Bay village). These designations are not intended to force growth but to plan for the impacts of growth and existing pressures on our housing stock and infrastructure.

4. Housing Element

p. 30 Table 4.1 FUE Years Vacancy Rades 5/b SIX Years	ā D
These are rental state and rentable Single family houses & should be clearly marked as such	ĺ
Vacancy's for owned properties showly be easily represented by number of homes sold por year (JEDCL Economic Indicators the accessor's office should know how many of these sold properties	d =)

These suggestions will be forwarded to the Planning Commission for consideration.

page 31.4th bullet — People who are fleeing or attempting to flee domestic violence, have no other residence and "lake" should be "lack" the resources to obtain other permanent housing.

Thank you for catching that typo.

Thank you for catching that error.

I From the SOP section: I believe the below procedures point to the lack of urgency and immediacy that will be necessary to mover our community from talking about solving the housing crisis to actually solving it. Monitoring, and then focusing efforts, are vague non-action criented verb statements that are fine, but I do not believe are enough to address the issues. I guess in this case, my comment would be a desire for more direct language that spells out an active plan that will not be misconstrued or overlooked. And on the second clause below (SOP3), it should say something like, "Once an adequate supply is reached, the CBJ government should seek..." To say that we should be facilitating new production at a rate that mimics growth implies that the problem is in keeping up, when in reality, our population is growing slowly but we are already significantly behind.

4.2 - SOP2 The CBJ government should monitor the inventory of all types of housing and

should focus efforts, funding and resources on producing the types of housing that have not yet

reached a sufficient supply to meet demand.

4.2 - SOP3 The CBJ government should seek and facilitate new housing production, for all

types, at an annual rate that mimics the growth rate of new households in Juneau, in order to

maintain adequate choice of residence type, location, and cost.

These suggestions will be forwarded to the Planning Commission for consideration.

2. I was very happy with the frank appraisal given regarding the vacant buildings downtown:

"The loss of safe and

habitable rental dwelling units within the compact downtown due to owner disinterest is damaging to the community's housing stock and contributes to the housing crisis as well as to

the blight of downtown Juneau.

Abandoned dwellings and deteriorating dwellings in the Downtown Historic District and nearby

older, historic neighborhoods threaten the health, safety and well-being of those neighborhoods. As property owners defer maintenance and avoid investments in their properties, the structures

thereon deteriorate and adjacent properties may become more vulnerable to fire and vandalism

due to the presence of the attractive nuisance of an abandoned building. Securing financing for

normal maintenance and repair of the neighborhood's occupied dwellings becomes more costly

to the homeowner due to the financial institution's perception of blight associated with

nearby abandoned building. Unless and until the community achieves a healthy vacancy rate, all

habitable dwellings are valued and needed and uninhabitable units should be rehabilitated or

replaced."

However, I think it would be valuable to include possible manners to encourage action by the CBJ or community to rehabilitate or bring those back into the housing stock. It was brave to identify the problem, but I think action will need to come from, or at least need to be guided by/approved by the city, and so would support some inclusion of possible resolution for that issue in the Comp Plan.

[The two comment boxes above are both for one comment, but were split due to formatting constraints]

These suggestions will be forwarded to the Planning Commission for consideration.

Introduction brings necessary attention to "affordability" being important to ALL, regardless of income level or housing preference.

Pg. 30

Source of data, 2010 Juneau Housing Needs Inventory, is out dated. Current info available from 2012 report.

Breakdown of vacancy rates important to show where the highest needs are regarding housing type.

Pg. 31 misspelling: population

Pg. 34 Figure is very confusing. Presents as broad categorization of groups being locked in one wage range...

Confusing: "According to 2000 Census data, 83% of the total year 2000 housing units were built from 1960 to March 2000. Only 17% of the residential units were 50 years or older. This is generally considered "sound" housing stock."

Pg. 35 Source of data 2010 JHNA report...should use 2012 data

Pg. 44 Should be done more often, every 2-3 years...

"4.1 – IA6 Support and encourage the Affordable Housing Commission and JEDC to update the Housing Needs Assessment Report at least every five years and monitor change in neusing conditions and assess whether policies, programs, guidelines and other mechanisms are achieving their objectives."

These suggestions will be forwarded to the Planning Commission for consideration.

5. Economic Development

Page 52 5.1 - IA2 3rd line raction annually through "it" should be "its" annual Economic Indicators analysis.

Thank you for catching that typo.

Ch. 5, p. 6; "Transportation is particularly significant to the development of regional commerce as Juneau is accessible only by marine and air transport. Goods, customers and information rely on the ability to travel in and out of the community rapidly, safely, and at the lowest cost to achieve maximum participation." In the early days of the ferry system, the ferry called downtown at all ports except Sitka and Haines. One could walk onto the ferry and walk off in cowntown Juneau. This concentrated economic activity. Dispersion of transportation links (ferry to Auke Bay, airplanes to the Mendenhall Valley) spreads out the activity and requires a car to get around.

Staff agrees with these observations.

On February 5 National Public Radio's Morning Edition aired an interview with urban scholar Richard Florida. He said, "... A dity or a metro region is much better off if it has a large share of knowledge workers, of innovators, entrepreneurs, artists, professionals that make up the creative class. The wages and incomes of that city go up. And I'm not the only person who's said that. The problem is that others have said this has a brickle down effect - that these wages benefit everyone. And I've been skeptical of that from the beginning. In fact, I pointed out that places that have large, creative class concentrations have greater levels of inequality. So what we did with the help of a colleague, Charlotta Me lander,

is we actually looked at the amount of wages and salaries people have left over after housing. When you do that, the creative class, they do better. They have more wages left over after paying for housing. But everybody clice does worse,"

This is Juneau over the past 60 years. We have had a large concentration of knowledge workers, mostly government employees. They have been good for the economy as a whole, but their wages have enabled them to bid up the price of housing. Per Table 5.1, housing in Juneau is 15% more expensive than in Anchorage, 23% more than in Fairbanks, and 40% more expensive than in Kodiak.

[The two comment boxes above are both for one comment, but were split due to formatting constraints]

This comment will be forwarded to the Planning Commission for consideration.

- 1. What is meant by 'sustainable development' of the AJ Mine Property?
- Where did the idea of a '5-year' action plan related to the AJ come from?
- 3. As currently written do you believe the draft Chapter states that the CBJ will evaluate and pursue, if appropriate, the development of the AJ Mine for mineral extraction?
- 4. There are other mining properties being evaluated by various parties within the boundaries of the CBJ. Do you think draft Chapter adequately addresses the CBJ's intent to support the development of those mining properties?
- 5. Since the opening of the Kensington there has been an extensive positive impact on the economy in Juneau and the property and sales tax to CBI. Has this been evaluated sufficiently in this Chapter including what needs to be done to continue to support our natural resource economy?
- Policy 5.16 does not refer to the potential further development of the AJ-Mine as a job and tax revenue creator. Is this an oversight?
- 1. This term is not defined, and would therefore be open to interpretation by future Assemblies.
- 2. The Planning Commission asked staff to involve JEDC in the review and revision of Chapter 5. Working with UAS, the JEDC board drafted suggested changes to the chapter that were discussed during the June 16, 2012 COW meeting. The Planning Commission chose to retain this suggested language.
- 3. The Comprehensive Plan is not capable of committing the CBJ to a particular course of action; it is used as a guiding policy document. So, if the Assembly continues to direct staff to move toward developing the mine, the Comprehensive Plan will support that, per Policy 5.13 and its supporting statements. If the Assembly does not pursue development of the AJ Mine, this will not be "inconsistent" with the Comprehensive Plan, but a political (and presumably economic) decision.
 - Additionally, staff's job is to compile comments and suggested changes and to present those to the Planning Commission, but not personally suggest substantial changes except where information is lacking or inaccurate, our personal beliefs regarding the outcome of any policy in the plan are somewhat irrelevant. This comment applies to many of your questions, and is not meant to be dismissive of your concern, but rather to recognize staff's ultimately rather small part in the process of drafting and adopting the Comprehensive Plan.
- 4. As the Comprehensive Plan is a guiding document, it defines the intent of the CBJ. So if the intent is to more actively promote, or conversely to oppose and restrict, then that intent is what is adopted in the Comprehensive Plan. That is, the Comprehensive Plan should address the CBJ's intent, whatever that intent is. If you believe that the Comprehensive Plan should provide more

- support for the mining industry than it does, please submit suggested changes or comments.
- 5. Policy 5.16 does not refer to any particular CBJ investment, but development of the AJ Mine could be supported by this policy. The policy was intended to be much more general than to focus on a particular project, so omitting the AJ from mention was neither an oversight nor intentional it is simply "out of scope" of the policy (more detailed than the policy).
- Page 75, second paragraph, there is a sentence that begins: "Employers must recognize this impediment to their
 operations...". What employers is the draft plan referring to and what is this statement based on? Has their
 page some study that indicates that employers don't recognize the impact of the housing shortage on their
 pusinesses?
- don't see a citing for footnote 4 on page 75. What is the source for that assertion?
- What is the source for the information and assertions made about innovation and entrepreneurship? What finding or other public process led to including this section?
- 4. What is the source for the information and assertions made about Environmental and Resource Development? What finding or other public process led to including this section?
- 1. This was suggested at least twice during the June 19, 2012 Committee of the Whole (COW) Planning Commission meeting with JEDC and UAS staff. Staff does not believe that it was meant as an indictment or statement that some employers fail to recognize this, but as a simple statement of fact that employers must recognize it in order to be successful.
- 2. For some reason (good catch, by the way), both footnote 4 and footnote 5 were printed with the label for footnote 1 on the following page. Footnote 4 is from the 2012 Benchmarking Report, Alliance for Biking and Walking. "Economic return on investment" is, in this case, referring to the number of jobs created per \$1 million spent.
- 3. The Planning Commission asked staff to involve JEDC in the review and revision of Chapter 5. Working with UAS, the JEDC board drafted suggested changes to the chapter that were discussed during the June 16, 2012 COW meeting. The Planning Commission chose to retain this suggested language.
- 4. The Planning Commission asked staff to involve JEDC in the review and revision of Chapter 5. Working with UAS, the JEDC board drafted suggested changes to the chapter that were discussed during the June 16, 2012 COW meeting. The Planning Commission chose to retain this suggested language.

6. Energy

Energy

See page 156 8.8 1A21. Juneau is blessed to be in an area generally suitable for the use of ground source geothermal heating. Priority should be given to the use of ground source geothermal over biomass for two reasons. First, ground source geothermal is carbon neutral and, therefore, is better for air quality and reduction in green house gases. Secondly, ground source is a way to forestall conversion to electric heat, thereby extending the capacity of our hydro resources. I suggest the AEL&P and CBJ explore a low interest loan program that would provide the capital needed for home conversions to ground source and make its use in new construction more likely. The loan could be paid back over the time period in which the difference between petroleum based heating and ground source pays for itself.

The Comprehensive Plan should also encourage micro generation of hydro power that could, under current state regulations, be sold to AEL&P thereby adding to our hydro power resources.

Page 156, 8.8 - IA21 relates to upgrading North Douglas Highway for safety improvements, and does not mention energy.

The top paragraph refers to prioritizing "ground source geothermal over biomass," which is related to 6.2 – IA2: "Promote conservation from fossil fuel heating systems to geothermal, biomass, or biofuel systems…"

The last paragraph refers to micro-hydro generation, which is related to 6.6 – IA6 "Amend the Land Use Code, CBJ49, to create a new land use category for small-scale energy production facilities...so that they are not held to the same permitting requirements as industrial-scale energy production facilities."

7. Natural Resources and Hazards

what into available for stream set backs etc. >

Development setbacks from cataloged anadromous fish streams (salmon streams) are required in the Land Use Code, CBJ 49.70.310 and .950(f), (g), and (h). These setbacks are regulatory tools that have been adopted in order to achieve the goals and policies of the Comprehensive Plan, including 7.1, 7.2, 7.3, 7.4, 7.7, 7.8, and 7.11, as well as 5.9 and 5.14.

I would like To see Responsible Timber harvisting in the Tongass

The Tongass National Forest is owned and managed by the United States Forest Service. The City and Borough of Juneau has minimal regulatory authority and no management authority in the Tongass.

Noise

We looked at the deletion to 7.10 SOP3, which now says "should this volunteer program [of noise abatement] not satisfy noise concerns of the public, a local noise control ordinance should be developed to require mandatory controls and measurable and enforced mitigation measures per 7.10.1A1." The side note says this language should be deleted because "This would not be legal, per AS 34.75.030." But this is flat wrong. AS 34.75.030 restricts municipal noise regulations of certain facilities under certain circumstances, and "facilities" is defined as "sport shooting facility or a private airport facility." (AS 34.75.090(2)), and applies only to existing shooting ranges and private airports, not to such facilities created after passage of a noise control law (AS 34.75.010(a)(1). Moreover, the same statute states, "Except as otherwise provided in this chapter, a municipality may regulate the noise level produced by a facility."

So the rationale for the proposed deletion is simply wrong; with only minor exceptions, i.e., existing private airports that have a grandfathered exemption, a municipality may pass and enforce local noise control ordinances.

There is a related problem with the proposed additional language to 7.10 SOP2, in which the intent of the proposed changes appears to be to limit requiring noise abatement devices such as berms and plantings to noise sensitive areas where the CBJ owns the roadway. Now it applies to all roadways and is explicit about state roadways. There is no reason that the CBJ should limit requirements for noise abatement features to city-owned roads when there is such a mix of city and state roads within the Borough. The problem is not preemption of state highway projects, as such features may be applied to adjoining properties regardless of ownership, and since the state, in conjunction with the Federal Highway Administration, routinely follows local noise regulations unless there is some specific authority and reason for it not to do so.

Regarding 7.10 – SOP3, staff agrees with your analysis and retracts the recommended deletion of the referenced sentence.

Regarding 7.10 – SOP2, staff disputes the supposed intent of the proposed changes. The new language acknowledges that the CBJ must own a roadway in order to regulate it; similarly, the state Department of Transportation and Public Facilities only manages roadways that they own, and the CBJ's regulatory authority is extremely limited on state rights-of-way. No substantial change to the existing language is proposed; the proposed changes are intended to improve clarity and readability only.




This comment is not explicit enough for staff to interpret its author's intent.

_	noise addressed in compolar
	helicopter seaplane
_	parard areas in subd. land along?
_	Claires Huy
	land stides

These comments are not explicit enough for staff to interpret their author's intent.

8. Transportation



Although light rail or other fixed-guideway transit systems can be very attractive, exciting projects, they are very expensive to construct. As an interim solution, the CBJ Transit Development Plan, available at http://www.juneau.org/capitaltransit/pdfs/adopted2.pdf, as well as the Comprehensive Plan, call for improving bus service through modification or expansion of the express or "trunk" line. See Policy 8.5 and 8.5 – IA2 through IA9.

4. Stop pushing the bike as transportation. For the majority of Juneau residents it is not feasible, desired or practical. Yes there are a small number who can use biking on a regular basis, for most people it doesn't work. Parents and daycare and kid's going to school and life's sociation just don't allow for biking as transportation; recreation yes, but not transportation. We won't even mention the weether problems. And yes we have tried biking. The bos system hasn't changed in the last thirty years, except for finally building a place for the drivers to take a break and use the restream as every other employee of CBI has had the right to have. Develop a plan that really encourages but use. Park and ride, a smaller bus, like a shadle bus every 15 minutes round to proof town to the valley, would make vost improvements and could be something that may be very successful.

There are several policies in the adopted and draft update that are directly related to this comment:

Policy 8.5 To promote a balanced, well-integrated local multi-modal surface transportation system that provides safe, convenient and energy-efficient access and transport for people and commodities.

Policy 8.6 To promote and facilitate transportation alternatives to private vehicles as a means of reducing traffic congestion, air pollution and the consumption of fossil fuels, and to provide safe and healthy means of transportation to all people.

Policy 8.8 To respond to the special transportation needs of each subarea of the CBJ and to integrate them into a borough-wide comprehensive transportation plan. This system should seek to reduce the consumption of fossil fuels by facilitating efficient routes of travel, convenient and rapid transit, and safe motorized- and non-motorized travelways.

These policies do not "push the bike as transportation," but they support the development of a transportation network that provides alternatives and choices for all people, on a location-appropriate basis. In more rural areas, a bicycle may not be a very comfortable or practical way to commute due to distances between trip origins and destinations (e.g. home and work); in more urbanized areas, such as between Douglas and downtown Juneau, a bicycle is an entirely practical means of transport on a regular basis. Ensuring that adequate facilities are in place to support walking, biking, and transit use improves the practicality of relying on these means of transportation, offering people additional viable options for their travel needs.

The CBJ is in the process of negotiating a contract with the firm Nelson\Nygaard for an update to the Transit Development and Transit Improvement Plans; this project will also include a Comprehensive Operational Analysis of the existing system to ensure that it is operating as efficiently as possible.

I feel that a second Gastineau Channel crossing is necessary for a needed detour alternative and for more efficient access to N. Douglas.

In the discussion of North Douglas in the Transportation Chapter (p. 155), the North Douglas crossing of Gastineau Channel is referred to as having been "identified as the CBJ's top transportation priority" "for over twenty years."

I thinks that CBJ should work with AK DOT to develop the alternate road from Fred Meyer's to the St. Paul's/Super Bear intersection.

8.8 – IA3 calls for the CBJ to work with DOT on the portion of that connection between Fred Meyer and the McNugget intersection.

CBJ should work with AK DOT to develop overcrossing bridges at Loop/Egan (Glacier Hwy) and Salmon Creek/Channel Drive.

Bus riders and pedestrians are crossing Loop Road and Back Loop Road without crosswalks and no overhead lighting. Drivers cannot see the peds until it is almost too late.

[The two comment boxes above were separate comments by the same individual, but are responded to here as a single comment]

The CBJ and DOT are coordinating efforts to improve pedestrian crossings, lighting, and other non-motorized and motorized transportation infrastructure throughout the community. The projects that you mention are not specifically listed in the Statewide Improvement Program (STIP) or the CBJ Capital Improvement Program (CIP) at this time; however, Egan Drive Pavement Rehabilitation will include new striping of the crosswalk at Salmon Creek/Channel Drive.

Projects that will improve pedestrian crossings of major state routes with more than new paint, and which are currently listed in the STIP include: Brotherhood Bridge; Riverside Drive Rehabilitation; Back Loop Road/Glacier Highway Intersection Improvements; Egan Drive Improvements - Main Street to Tenth Street; Glacier Highway Bike and Pedestrian Improvements; and, Mendenhall Loop Road Improvements.

Mid-block crosswalks are actually more dangerous than a lack of crosswalks – this may seem counter-intuitive, but if a pedestrian knows that they need to look both ways and wait for a safe time to cross a street, they are much safer than if there is a crosswalk but no intersection or traffic control device (e.g. stop sign), since the crosswalk gives the pedestrian a false sense of security and places more responsibility on the driver to remember that a crosswalk exists and may be occupied.

These suggestions and comments will be forwarded to the Planning Commission for consideration.

The left turn lane from Egan Drive to Fred Meyer's REALLY needs to be closed or modified.

This turn lane was recently reconstructed by DOT to improve sight distance and safety. This comment will be forwarded to the Planning Commission for consideration.

A lack of taxis at the airport, especially after 9:00pm, is a significant problem with locals and visitors who are forced to stand in the weather and wait, sometimes for an hour, for a taxi.

This comment will be forwarded to the Planning Commission for consideration.

9. Parks, Recreation, Trails and Natural Area Resources

5. We may have missed this point, but we did not see in the plan for more recreation area development along the Clacier Hwy road system. There are so many opportunities for samping, planicking and outdoor activities along the water and inland out the road. More areas need to be improved for restroom facilities, garlage receptables, overnight and day use. Not all luneauites can attend boots and this area is perfect for improvements for access to the water and the recreation it provides.

The Parks and Recreation Comprehensive Plan (http://www.juneau.org/parkrec/documents/Finalasrevised12-2007_000.pdf) addresses specific subarea needs for recreation; some of these projects are listed in the subarea discussions in Chapter 11 of the Comprehensive Plan. Subareas 1 and 2 include projects such as those that you suggest.


10. Land Use

Comments relevant to this chapter are located under: 3. Community Form; 4. Housing Element; and elsewhere. No direct comments on this chapter received to date.

11. Land Use Maps



There are no changes to land use designation boundaries in this update; only select land use designation names (labels) and the extent of one New Growth Area on West Douglas are proposed as changes.



You are absolutely correct – great catch! In the 1984 update, the Auke Rec area had no land use designation applied to it; the area was first designated as "FP" (Federal Park) in the 1996 update to the Comprehensive Plan. The designation "Federal Park" has never been defined or described in the Comprehensive Plan (1996, 2003, and 2008 updates). Staff will recommend that the Planning Commission add a very brief description of this designation to Chapter 11:

"Federal Park (FP) Federal Parks are public lands owned by federal agencies and managed for recreational use."

This designation only applies to the Auke Rec and Lena Cove areas.

Reviewing the history of this designation also caught that "SP" (State Park) is not described or defined in the draft update – or its predecessors. Staff will recommend that the Planning Commission add a very brief description of this designation to Chapter 11:

"State Park (SP) State Parks are public lands owned by state agencies and managed for recreational use."

This designation only applies to areas at Bridget Point, Eagle Beach, Shelter Island (near Handtroller's Cove and Halibut Cove), and Amalga Harbor.

Request our lots ful to TK (commical)

Property was and as Gun sales light Building Ship

Ship around 1981- They 20 x 4 x 12

[1st St. in Douglas]

Properties along both sides of 1st St. in Douglas at the south end of the street are designated as "M/MU" (Marine Mixed Use) in the draft maps, as they are in the adopted 2008 maps. Both the TTC (Traditional Town Center – draft 2013 maps) and the MU (Mixed Use – adopted 2008 maps) designations, which abut properties along this portion of 1st St., are very similar to the M/MU designation, with the exception that residential densities may be higher in TTC (18 dwellings/acre or more, compared to 10-60 dwellings/acre in M/MU) and marine-related services are favored in the M/MU designation. Under either the M/MU or TTC designation, appropriate zoning districts might include multifamily residential zones, but Mixed Use (MU and MU2) or Commercial (LC, GC, and WC) zoning districts would be most appropriate under the land use designations. Currently, the properties along the water side of 1st Street near the harbor are zoned WI (Waterfront Industrial) and those along the uphill side are zoned GC or LC.

As it turns and gets further from the harbor, 1st St. enters an area designated as MDR (Medium Density Residential), which is zoned D-18 (18 multi-family dwellings per acre). Most commercial uses are not permitted in this residential zoning district, nor does the MDR designation support commercial or industrial uses in this area.

Downtown/Willoughby District

The vitality of Juneau as the capital city rests on the vitality of downtown. One of the most significant steps we can take in this regard is to greatly increase housing in the downtown area, meeting the needs of a range of people who prefer to live in a walkable community. I support the efforts made to increase housing density allowances in the downtown and to redevelop the Willoughby District. There are challenges to achieving the goals in both the Comp Plan for downtown and the Willoughby District. However, CBJ should be willing to become partners with private interests to move ahead. I particularly support use of the financial tools in Chapter 7 of the Willoughby District Plan and encourage other tools, such as tax incentives, property tax deferrals and low interest loans to achieve a more aesthetic and culturally relevant look to downtown and to increase the mix of residential and commercial uses.

Downtown is plagued by vacant and blighted buildings, underused spaces and an excess of vacant office. I encourage the Comp Plan to address the use of condemnation and differential property taxation to encourage renovation or demolition and rebuilding of downtown buildings. Further, I would encourage a look at possibly zoning the South Franklin corridor as a special business zone in which property assessments reflect its use for tourism and seasonal business and keep those assessments from inflating those of other buildings in downtown.

Downtown had for a period of time in the mid 1980s a "ride free" circulator bus which ended when federal funds expired. I believe the Comp Plan should work in concert with the upcoming CBJ Transit Plan to identify routes for a fixed guideway circulator to encourage transit oriented development in the downtown and Willoughby District. A circulator will make distant parking more feasible. As an implementing measure for reducing congestion and encouraging residential development, I also would suggest that CBJ work with the federal GSA to develop a federal parking garage that would provide spaces not only for federal employees (freeing up on street parking in the flats) but also for state employees and local residents. Having a parking structure where developers or renters could lease parking spaces would encourage residential development in the Willoughby District.

The SLAM will be a wonderful "anchor" to redevelopment of the Willoughby District. But it is not enough. CBJ should assure that the "super blocks" are broken up and that an additional exit to Egan Drive is developed to move traffic. The new streets would be a good route for a circulator.

A revitalized downtown needs to link the downtown core with the Willoughby District. I urge that CBJ consider using cruise ship revenues to install a covered motorized access at the Fifth Street stairs. An outdoor elevator, escalator, tram or similar conveyance is found in many cities (e.g., Quebec City,

Istanbul) to connect parts of town at different heights. Such a convenience would make it easier for tourists to go from the Capital Building to the SLAM and would make Juneau a more walkable city.

[The four comment boxes above are all for one comment, but were split due to formatting constraints]

Many of the suggestions above are discussed in the draft 2013 Comprehensive Plan, as well as in the currently-adopted 2008 Comprehensive Plan. Policies 8.5, 8.6, and 8.8 are particularly applicable, and 8.8 – IA3 and IA5 are directly related to downtown Juneau. Guidelines and Consideration #13 for Subarea 6 (Chapter 11) also discuss and supports many of the items suggested above.

West Douglas

I do not support the development of West Douglas because, despite the standards for a "stand alone" community, this development would undoubtedly contribute to sprawl and increased traffic on the North Douglas Highway which is not designed for additional traffic. If developed, I am sure it would precede a Bench Road completion and would endanger current users (pedestrians, children, bicyclists, etc.)

This suggestion will be forwarded to the Planning Commission for consideration.

New Housing Area

The Comp Plan does not address the suitability of using uphill land in the first half mile to mile of the North Douglas Highway for higher density housing. If the Bench Road were built and an easement used

to access the North Douglas Highway, the uphill properties, some of which I believe belong to CBJ, could, when suitable, be developed as close to town housing, A great deal of work would need to be done to assess whether this is possible, but I believe it would be wise to start this exploration now. If some of the land belongs to CBJ, CBJ could lease it rather than disposing of it and, thereby, reduce the cost of housing.

[The two comment boxes above are both for one comment, but were split due to formatting constraints]

The area described is designated as "MDR" (Medium Density Residential), which is intended for development at densities of 5-20 dwellings per acre. This area is designated as "ULDR (T) MDR" (Urban Low Density Residential (Transitioning) to Medium Density Residential) in the currently-adopted 2008 Comprehensive Plan. Public water and sewer have recently been extended to serve these properties, and many properties have already been re-zoned to allow higher density development.

In my review of the CBJ Comprehensive Plan, I noted that Chapter 11, Map E on page 14 and Map F on page 15 do not accurately identify all land between Glacier Highway. Auke Lake, and the Back Loop Road belonging to UAS as IPU. I attach the most recent and current information from our Master Plan: Figure 2.3 Juneau Auke Lake Land Use Diagram from page 10 of the Master Plan. The plan is currently before the Regents for review and adoption.

The IPU (Institutional and Public Use) designation is appropriate for some UAS-owned land, but not all of it. For example, the main campus, with offices, library, classrooms, research facilities, residential dorms, food service, etc. is an "institution" that should be within an IPU designation. Other UAS-owned properties, such as those where the University plans on developing or selling property for residential development, should be designated for residential or other appropriate uses.

12. Public and Private Utilities and Facilities

Water Plan

The Comprehensive Plan has sections on Water Quality and Watersheds. The cBJ recently adopted a document called a "drinking water plan" which does not, in fact address water quality or watershed needs. I strongly advise developing a more detailed section which addresses the maintenance and replacement needs of Last Chance Basin, as well as the additional infrastructure that will be required to develop filtration and distribution of Salmon Creek water, set some standards for sale of water, and provide for more appropriate data collection regarding water quantity and quality.

The Drinking Water Plan referenced is available at http://www.juneau.org/engineering/AJ MINE/documents/Municipal Drinking W

ater_Supply_Plan_COW_12_3_12.pdf; the adopting Resolution http://www.juneau.org/engineering/AJ_MINE/documents/Final_Res_2620.pdf. Water quality and watershed needs are discussed in the Watershed Control and Wellhead Protection Program: Gold Creek http://www.juneau.org/cddftp/documents/WatershedControlandWellheadProtecti onProgramGoldCreekSource.pdf), and the Last Chance Basin Management Plan (at http://www.juneau.org/cddftp/documents/LastChanceBasin-1994.pdf) which have both been adopted by ordinance as part of the Comprehensive Plan. The Drinking Water Plan, which was adopted by resolution, is legally subservient to and should promote the goals and policies of the two related documents that are adopted as part of the Comprehensive Plan.

First, I want to thank the CBJ for including the regulation of wireless communications facilities (WCFs) in the proposed 2013 comprehensive plan updates. Despite federal limitations on local zoning powers, I believe some regulation is possible at the local level. Also, such regulation is prudent given the World Health Organization's 2011 classification of wireless radiation as a Class B carcinogen (possibly carcinogenic to humans). See http://www.iarc.fr/en/media-centre/pr/2011/pdfs/pr208_E.pdf . That said, I have the following suggestions for amendments to the proposed draft.

1. In the introductory language, delete "unknown" before "health risks". The perception of health risks in based on studies of wireless transmitters that are quite specific about the health risks---increases in cancer rates, depression, nausea, difficulties in concentrating, etc. within 300 - 400 meters of WCFs. See http://www.bioinitiative.org. I understand that the CBJ does not want to take a position on the health issue, but the language already hedges that bet by referring to "perceptions" of health risks. Adding "unknown" is unnecessary and, given the specificity of the studies, inaccurate.

This suggestion will be forwarded to the Planning Commission for consideration.

Development Guideline 12.11-DG1: Delete "encourage" and insert "require", and delete "to the extent possible" and insert "except as technically necessary for adequate coverage." The only reason for locating WCFs where they will have adverse effects on the community should be technological necessity.

This suggestion will be forwarded to the Planning Commission for consideration.

3. Add a new 12.11-DG3 as follows: "Provide certainty to the wireless industry that WCFs will be allowed in designated locations, and provide certainty to the community that WCFs will not be allowed in other locations." The ultimate purpose of a WCF master plan should be (1) to assure the wireless industry that it will be able to install WCFs in places that will provide adequate coverage, without having to fight the community WCF-by-WCF; and (2) to assure members of the community that they will not have a WCF installed next to their residence unless their residence abuts a WCF zone. My husband and I are in the process of downsizing, but when we discuss buying a home, a major consideration is the possibility that a WCF could be installed nearby and we would have to sell our home. This possibility makes renting a lot more attractive. I think that providing certainty to landowners and the wireless industry is an adequate justification under federal law. For instance, zoning laws typically prohibit industrial operations in residential areas, not necessarily because of the environmental or health effects of industrial operations—some of which can be quite clean—but because they are not appropriate in residential areas, and landowners need the certainty that inappropriate uses will not be allowed next to their homes just as industry needs to know that it will have places to locate without opposition. The same is true of WCFs.

This suggestion will be forwarded to the Planning Commission for consideration.

4. 12.11-IA6: Delete "encourage" and insert "require" and delete "preferred". The reason for this change is explained in #3 above, namely that WCFs should be confined to designated areas.

This suggestion will be forwarded to the Planning Commission for consideration.

5. 12.11-IA7: I have mixed feelings about hiding WCFs. While I can understand why people want to hide them, I personally want to know where they are so I can avoid them. I suggest either deleting this provision, or adding another that would read " Every owner of a WCF shall disclose the location of the WCF to the CBJ, which will post the locations on the CBJ's website."

This suggestion will be forwarded to the Planning Commission for consideration.

PAGE 2007 or Death/10 20 to edition & "Winstern Communications Facilities"
The opening penagonal impries that Toward" communications facilities
due to restrictions by the TCA of 1996. This is histographing and
words. A Towar is a structural AND DEED not is initiary RF whomas
Section 332 (C)(y) OF THE TCA is CAUTO "PRESENDATION OF LOCAL
ZOWING Authority". The TCA does not regulate Toward but is
constituted with Proposed wire restricts on FCC licensed wireless
captures. Toward circ other structures in Junear, CAN BE required
by the CBD. Section 332 (C)(1)(A) OF the TCA. "Nothing in the
TCA shall Limit on Affect the puthority of a State on local government
over Decisions regarding placement, constanction on modification one pensonal
wireless Facilitai."
TFINE and plan is "Not Absolute." then the naturally contenting AND involved.
Integrate As Proposed Should be Removed on convected.

These suggestions will be forwarded to the Planning Commission for consideration.

1. The opening paragraph (above) incorrectly combines WCFs with "towers" or "structures", then at the end it states that local regulation of WCFs is restricted and "some" concerns cannot be addressed. While this proposal makes regulation convenient for some it is confusing and denies due process and or the rights of others by ignoring Section 332(c)(7)(A) which clearly states that, except as provided far in Section 332(c)(7), nothing in the TCA shall limit proffect the authority of a State or local government over decisions regarding the placement, construction, and modification of personal wireless facilities. Section 704(a)(7)(B)(iv) prohibits the regulation of a personal wireless service facility on the basis of radio frequency emissions, and towers/poles cannot emit. Retradiation. The Telecommunications Act does not regulate "towers." Towers are fails tructures that have been regulated by CBJ prior to the Telecommunications Act of 1996. The Telecommunications Act is concerned with personal wireless services or FCC licensed wireless carriers not the structures they are attached to.

This suggestion will be forwarded to the Planning Commission for consideration.

2. I've been told by staff that the Comp Plan is a "not absolute" document. If that is true then the absolute and incorrect language in this new WCF section (or subsections) should be removed or accurately display what the TCA of 1990 states. If the CBJ and the PC wants to give away ALL CONTROL over the wireless industry, this proposed language will do that quite well. But I'm pretty sure that is not what any of us want.

This suggestion will be forwarded to the Planning Commission for consideration.

3. Since June of 2008, IALMOST DYEARS AGO Imyself and others have been asking CBJ to develop a Wireless Plan but both the CBJs guided and unguided efforts, since their have yielded nothing substantial. At we've said many times there are consultants that can be hired to assist if needed. Talso believe that if the CBJ is everable to artually draft and adopt any WCF regulations, they belong in the Municode, not the Comp Plan.

The Wireless Master Plan (WMP) project, TXT2009-00007, has been a long and complicated review, which has required CBJ staff to become familiar with a complex topic that was beyond our previous expertise. Our hired consultant, CityScape, continues to work on a draft WMP. The proposed language in the

Comprehensive Plan regarding Wireless Communications Facilities (WCF) is intended to guide the development and adoption of both the WMP and future enforceable ordinances in the municipal code.

4 Most of the remainder of these draft WCL proposals below are requirements that would have been a good start 5 years ago before the recent [and anticipated] flurry of tower construction. Hopefully we can make some sensible and accurate progress before the next round of construction. 12.11-145 is language that was NOT applied when the opening statement for this section was written.

This suggestion will be forwarded to the Planning Commission for consideration.

- 13. Community Services

 No comments received to date
- 14. Community Education and Services *No comments received to date*
- 15. Cultural Arts and Humanities *No comments received to date*
- 16. Historic and Cultural Resources *No comments received to date*
- 17. Community Development

 No comments received to date
- 18. Implementation and Administration
 - The additional plans adopted by ordinance as part of the Comprehensive Plan (per Title 49)should be listed in an Appendix or in Chapter 18, or Chapter 10. It would make information more accessible to folks just learning how to use the Comp Plan, and would make the document more complete. Additionally, refer folks to Code (Title 49) for the most up-to-date list.